

GOPEN ACCESS

Citation: Mahardja B, Hobbs JA, Ikemiyagi N, Benjamin A, Finger AJ (2019) Role of freshwater floodplain-tidal slough complex in the persistence of the endangered delta smelt. PLoS ONE 14(1): e0208084. https://doi.org/10.1371/journal. pone.0208084

Editor: Ismael Aaron Kimirei, Tanzania Fisheries Research Institute, UNITED REPUBLIC OF TANZANIA

Received: January 31, 2018

Accepted: November 12, 2018

Published: January 2, 2019

Copyright: This is an open access article, free of all copyright, and may be freely reproduced, distributed, transmitted, modified, built upon, or otherwise used by anyone for any lawful purpose. The work is made available under the <u>Creative</u> Commons CC0 public domain dedication.

Data Availability Statement: Growth and diet data are provided in the Supporting Information files. Fish catch data from the Yolo Bypass is available on the Environmental Data Initiative website: Interagency Ecological Program (IEP), Schreier B, Davis B, Ikemiyagi N. Interagency Ecological Program: Fish catch and water quality data from the Sacramento River floodplain and tidal slough, collected by the Yolo Bypass Fish Monitoring Program, 1998-2018; 2018 [cited 2018 Oct 17]. Database: Environmental Data Initiative. Available **RESEARCH ARTICLE**

Role of freshwater floodplain-tidal slough complex in the persistence of the endangered delta smelt

Brian Mahardja ¹*, James A. Hobbs², Naoaki Ikemiyagi¹, Alyssa Benjamin³, Amanda J. Finger³

1 California Department of Water Resources, Division of Environmental Services, West Sacramento, California, United States of America, 2 University of California–Davis, Department of Wildlife, Fish and Conservation Biology, Davis, California, United States of America, 3 University of California–Davis, Department of Animal Science, Genomic Variation Laboratory, Davis, California, United States of America

^m Current address: United States Fish and Wildlife Service, Delta Juvenile Fish Monitoring Program, Lodi, California, United States of America

* brian_mahardja@fws.gov

Abstract

Seasonal floodplain wetland is one of the most variable and diverse habitats found in coastal ecosystems, yet it is also one of the most highly altered by humans. The Yolo Bypass, the primary floodplain of the Sacramento River in California's Central Valley, USA, has been shown to provide various benefits to native fishes when inundated. However, the Yolo Bypass exists as a tidal dead-end slough during dry periods and its value to native fishes has been less studied in this state. During the recent drought (2012–2016), we found higher abundance of the endangered Delta Smelt (Hypomesus transpacificus), than the previous 14 years of fish monitoring within the Yolo Bypass. Meanwhile, Delta Smelt abundance elsewhere in the estuary was at record lows during this time. To determine the value of the Yolo Bypass as a nursery habitat for Delta Smelt, we compared growth, hatch dates, and diets of juvenile Delta Smelt collected within the Yolo Bypass with fish collected among other putative nursery habitats in the San Francisco Estuary between 2010 and 2016. Our results indicated that when compared to other areas of the estuary, fish in the Yolo Bypass spawned earlier, and offspring experienced both higher quality feeding conditions and growth rates. The occurrence of healthy juvenile Delta Smelt in the Yolo Bypass suggested that the region may have acted as a refuge for the species during the drought years of 2012-2016. However, our results also demonstrated that no single region provided the best rearing habitat for juvenile Delta Smelt. It will likely require a mosaic of habitats that incorporates floodplaintidal sloughs in order to promote the resilience of this declining estuarine fish species.

Introduction

Floodplain wetlands are highly dynamic environments, located at the interface of lowland-riverine and coastal ecosystems that play a crucial role in estuarine productivity [1,2,3]. During



from: https://doi.org/10.6073/pasta/

Oab359bec7b752c1f68621f5e1768eb0 Summer Townet Survey and 20-mm Survey fish catch data are available from California Department of Fish and Wildlife website (https://www.wildlife.ca.gov/ Regions/3). Water temperature data is available from California Department of Water Resources website (https://cdec.water.ca.gov/). The Summer Townet Survey, 20-mm Survery Fish catch data, and the Water Temperature data are are not owned nor collected by the authors of this study. Those interested can access the data via the provided links in the same manner as the authors.

Funding: Funding to JAH was provided by the California Department of Water Resources Contract #4600011145, the California Department of Fish and Wildlife Contract #D1583004 and Proposition 1 Grant from California Department of Fish and Wildlife Contract #P1696005. Funding to AB and AJF was provided by the California Department of Water Resources Contract #4600011066. The funders had no role in study design, data collection and analysis, decision to publish, or preparation of the manuscript.

Competing interests: The authors have declared that no competing interests exist.

dry seasons, floodplain wetlands exist as shallow channel habitats that can act as hotspots of local primary and secondary productivity [4], sequester large amounts of carbon [5], and provide drought refugia for wildlife [6]. Meanwhile, floodplain inundation during wet seasons can increase in-situ productivity as well as deliver sediment, nutrients and productivity downstream, providing a mosaic of inter-connected riverine, floodplain and estuarine landscapes [2,7,8,9]. In coastal systems, floodplain wetlands can function as productive nursery habitats for fish exhibiting a diversity of life histories [10,11,12]. This nursery function stems from the shallow ephemeral nature of inundated floodplain wetlands, providing refuge from large predators and high densities of prey for rapid growth [8,9,13,14,15,16,17].

Despite the diverse array of benefits they provide, many floodplain wetland habitats around the world have been heavily degraded by channelization, water diversion and conversion to agricultural lands [18,19]. Moreover, the pressure to further alter wetland habitat for resource development will likely intensify as human populations continue to expand [20,21]. Given that habitat loss is one of the primary drivers of biodiversity loss and erosion of ecological resilience, additional reduction in wetland habitat is expected to have adverse effects on the biodiversity and ecological functioning of estuarine ecosystems [21]. This erosion of ecological function is further exacerbated by drought conditions, which are intensifying in the west with changing climate [22]. Due to the myriad of anthropogenic perturbations to floodplain wetland habitats, it is imperative to gain a better understanding of their ecological function and role in providing resilience to species that depend on these habitat mosaics.

Similar to other estuaries around the world, the historic floodplains and wetlands of San Francisco Estuary, California, USA (hereinafter SFE) have been largely reclaimed for agriculture and urban development [23,24]. Within the upper SFE, over 90% of freshwater wetland habitats have been lost since the 1800's and replaced with leveed channels and deep open waters, that have little to no connectivity to former floodplain habitats [25,26]. This extensive landscape transformation, along with other changes such as the introduction of invasive species, increase in contaminant inputs, and alteration of freshwater flows to the SFE have contributed to the steep decline of multiple native fish species over the past two decades [27,28,29].

The Delta Smelt (Hypomesus transpacificus), a small euryhaline osmerid fish endemic to the tidal freshwater and brackish portions of the SFE, is among the fish species that has experienced a long-term decline in abundance [29,30]. Although the species was historically common in the SFE, a rapid decline in the Delta Smelt population during the 1980s resulted in its listing as threatened under the California and Federal Endangered Species Acts in 1993. Further decline in the abundance of the Delta Smelt around 2000 led to its up-listing to endangered status under the California Endangered Species Act in 2009. Today, efforts to restore tidal wetland habitats in the SFE are ongoing to help recover populations of several threatened and endangered fish species, including the Delta Smelt [31]. The Yolo Bypass, one of the largest remnant floodplain habitats in the SFE, has been specifically identified as a key area for tidal wetlands and floodplain restoration [31]. It has been hypothesized that Delta Smelt would benefit from tidal wetland restoration and environmental flows through export of lower trophic food web productivity to the surrounding environment [32]. However, previous studies on Delta Smelt have solely focused on open water habitat, where Delta Smelt have primarily been found in the past few decades [33,34,35,36]. To date, no studies have examined diet and growth of Delta Smelt in tidal wetland habitats.

In this study, we examined the growth, via otolith microstructure, and diet of Delta Smelt collected at a floodplain-tidal slough wetland complex in the Yolo Bypass to improve our understanding of how the species utilizes tidal wetland environment. More specifically, our research questions are: (i) Do juvenile Delta Smelt grow faster in a floodplain-tidal slough

complex? (ii) Do juvenile Delta Smelt in floodplain-tidal slough complex hatch earlier in the year than other areas? (iii) What are the primary prey items for Delta Smelt in a floodplain-tidal slough complex such as the Yolo Bypass? We hope to provide insight into the potential impact of future tidal wetland habitat restoration in the SFE by answering these study questions.

Methods

Ethics statement

Fish collection for this study was done under the United States Endangered Species Act Section 7 Biological Opinion (file number 1-1-96-F-1 and 1-1-98-I-1296) and the California Scientific Collection Permit #10842.

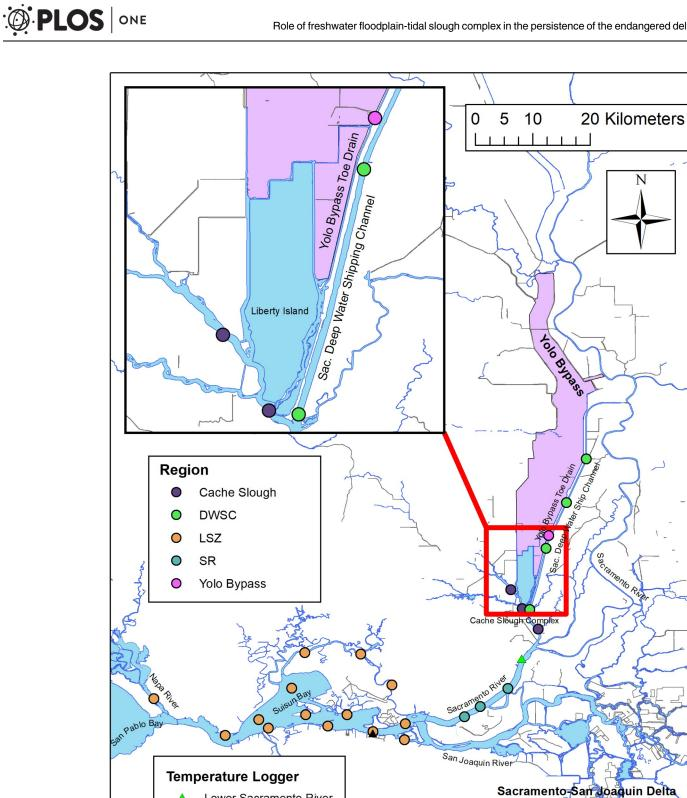
Study area

The SFE is one of the largest estuaries on the west coast of the United States. The estuary includes San Francisco Bay to the west, which is heavily influenced by marine waters, the brackish Suisun Bay region in the middle, and the tidal freshwater complex of the Sacramento-San Joaquin Delta to the east (Fig 1). Comprising a large portion of the northern region of the Sacramento-San Joaquin Delta is the Yolo Bypass. The Yolo Bypass is the primary floodplain of the San Francisco Estuary (approximately 61 km long and 240 km²), and has been engineered as a partially leveed basin to convey the majority of Sacramento River flow during high water events in winter and spring [37]. During the summer and early fall, the wetted area in the Yolo Bypass is mainly restricted to the "Toe Drain" a narrow (\leq 50 m wide) and shallow (< 5 m deep) tidal dead-end slough along the eastern edge of the bypass that empties the floodplain and provides agricultural water supply. During these drier periods, the flow within the Yolo Bypass Toe Drain is largely influenced by tides and agricultural discharges upstream. As a result, the Yolo Bypass Toe Drain has extended periods of net negative outflow at times in the summer and fall due to local water diversions. Connectivity between the Yolo Bypass and the lower San Francisco Estuary is maintained through the Cache Slough complex, a turbid backwater area adjacent to the Yolo Bypass that also contains various dead-end tidal sloughs and fringe marsh habitat [38].

Field sampling

The California Department of Water Resources' Yolo Bypass Fish Monitoring Program (YBFMP) has conducted fish monitoring in the Yolo Bypass since 1998 [39,40, 41]. For up to seven days a week between January and June, the YBFMP operates a 2.5-meter rotary screw trap located in the Yolo Bypass Toe Drain to sample out-migrating juvenile fishes. The rotary screw trap is checked daily and any fish over 25 millimeters (mm) in fork length is identified to species and measured for length in the field. The YBFMP generally observes adult Delta Smelt between February and April and juvenile Delta Smelt between May and July [42]. Delta Smelt collected by the YBFMP for this study were collected from mid-May through June, assigned a unique fish identification number in the field, measured for fork length to the nearest 1-mm and preserved in 95% ethanol.

Juvenile Delta Smelt were also collected throughout the San Francisco Estuary by the California Department of Fish and Wildlife's Summer Townet Survey [43]. The Summer Townet Survey samples juvenile and smaller-sized fishes using a 2.5 mm mesh conical net from June to August each year at multiple locations from San Pablo Bay to the upstream portion of the Sacramento-San Joaquin Delta. In this study, we focused on Delta Smelt collected by the Summer



Lower Sacramento River Sac-SJR Confluence 3 Fig 1. Map of the upper San Francisco Estuary depicting the sites at which Delta Smelt was collected, their region classifications, and the locations of temperature loggers. DWSC = Sacramento Deep Water Ship Channel, LSZ = low salinity zone, SR = Sacramento River. Blue colored region indicates water bodies (perennially wetted area) in the estuary and purple colored region denotes the extent of Yolo Bypass floodplain that can be inundated during flooding events.

https://doi.org/10.1371/journal.pone.0208084.g001

Townet Survey in the month of June between 2010 and 2014 for comparison with fish collected by the YBFMP. Delta Smelt collected by the Summer Townet Survey were assigned a unique fish identification number in the field, measured for fork-length to the nearest 1-mm and either preserved in 95% ethanol (2010–2011) or frozen in liquid nitrogen (2012–2014) (Table 1). Although several Delta Smelt were captured at locations outside of Yolo Bypass in June of 2016 (S1 Fig), these fish were either released back into the water or preserved in formalin that typically bias further otolith analysis [44]. For Delta Smelt size and catch number comparison, we also used data collected from the California Department of Fish and Wildlife's 20-mm Survey, a monitoring program that samples post-larval and early juvenile fishes using 1.6 mm mesh conical plankton net from March to August each year at various locations around the San Francisco Estuary [45]. For fish growth and hatch date comparisons between Yolo Bypass and the rest of the San Francisco Estuary, we focused on juvenile Delta Smelt (defined as fork length <60 mm) because we expect juvenile fish conditions to generally reflect the regions in which they were captured due to their reduced mobility relative to adults.

Study species

Delta Smelt is an annual fish species that typically exhibit a semi-anadromous life history. Young-of-year Delta Smelt are spawned in freshwater during springtime, but migrate downstream to the low salinity portion of the estuary (~1 to 6 parts per thousand) fairly quickly during late spring and early summer [29,43]. The majority of the species remain in this low salinity zone throughout most of the year and migrate upstream to freshwater for spawning when flows increase during the winter [46]. The low salinity zone of the San Francisco Estuary is typically located between the Suisun Bay and the confluence of the Sacramento and San Joaquin Rivers (Fig.1) depending on the amount of freshwater flow into the Sacramento-San Joaquin Delta. In the past several years, the numbers of juvenile and adult Delta Smelt observed in the Yolo Bypass Toe Drain, a perennially freshwater habitat, have increased [42]. Sommer et al. [47] noted that a portion of the Delta Smelt population may remain in freshwater throughout their entire lives, but it was unclear if a freshwater floodplain-tidal wetland complex such as the Yolo Bypass represents a suitable or fringe habitat for Delta Smelt.

Table 1. Number of juvenile Delta Smelt analyzed for otolith microstructure in this study, sorted by region and year. All fish collected at the Yolo Bypass were genetically confirmed as pure Delta Smelt. Cache is Cache Slough region, DWSC is Sacramento Deep Water Ship Channel, LSZ is low salinity zone, SR is Sacramento River, and Yolo is Yolo Bypass. Numbers in parentheses indicate the number of fish that were also processed for diet analysis, followed by the number of fish with stomach content intact.

Year	Region						
	Cache	DWSC	LSZ	SR	Yolo, YBFMP		
2010	0	0	21	3	2 (2,2)		
2011	13	19	38	1	0		
2012	13	36	25	8	6 (6,4)		
2013	9	24	35	9	15 (15,11)		
2014	0	22	0	27	5 (5,5)		
2015	1	3	0	0	34 (34,20)		
2016	0	0	0	0	6		

https://doi.org/10.1371/journal.pone.0208084.t001

Genetic assignment

The Wakasagi (*Hypomesus nipponensis*), an introduced osmerid species in the San Francisco Estuary, can sometimes co-occur and hybridize with the Delta Smelt. Hybrids of the two osmerid species were previously found in the Yolo Bypass [48]; however, the two species are morphologically similar and accurate identification of hybrids by morphology alone may not be feasible [49]. Moreover, a large portion of juvenile osmerids that the YBFMP collected were partially degraded, leading to possible misidentifications. Therefore, the YBFMP has conducted genetic species identification on all osmerid fish collected and preserved by the program since 2010 [50]. For all genetic samples, 24 single nucleotide polymorphism (SNP) assays were used to determine the species or hybrid status of each fish. Only fish genetically assigned as pure Delta Smelt were used in this study. Details on the assay development and genetic assignment method can be found in Benjamin et al. [50].

Otolith microstructure

Sagittal otoliths were dissected from the fish cranium using ultra-fine forceps (Dupont SE140, stainless steel) and stored dry in tissue culture trays. Before mounting, otoliths were "cleared" by soaking in 95% ethanol for up to 24 hours. Otoliths were then mounted onto glass slides with Crystal Bond thermoplastic resin in the sagittal plane, ground to the core on both sides with 1,200 grit wet-dry sandpaper and polished with a polishing cloth and 0.3-micron polishing alumina on polishing wheel (MIT Corp). Otoliths were digitized with a 12-Megapixel digital camera (AM Scope) at a magnification of 20X with an Olympus CH30 compound microscope. Digital images at 20X magnification were merged into a complete image of a transect from the core to the dorsal edge (Adobe Photoshop) at a 90° angle from the primary axis of the otolith.

In a previous study, otolith increments in Delta Smelt were determined to form daily and accurately represent age [51]. Otolith daily increments were enumerated to estimate age using calibrated images in Image-J 4.0 (United States National Institutes of Health; <u>https://imagej.nih.gov/ij</u>/). Aging was conducted by two readers and evaluated for age agreement using the Average Percent Error (APE). If the APE between readers for an individual was greater than 10%, a third reading was done by a senior age reader and the age reading most dissimilar was discarded.

Individual growth rate (G) for each fish was calculated by:

$$G = \frac{Length_{at \ capture} - Length_{at \ hatch}}{Mean \ Age}$$

Where age was the mean number of otolith increments from multiple age readings and length at hatch was assumed to be 5.2 mm, the mean size at hatch from the captive Delta Smelt population maintained by the UC Davis Fish Conservation and Culture Laboratory [51]. The hatch date for each fish was calculated by subtracting the mean age from the capture date and was reported as the number of days from January 1st.

Diet composition

A subset of the genetically-verified juvenile Delta Smelt collected at the Yolo Bypass were examined for diet composition (N = 63) (Table 1). The intact stomach was removed from each individual fish and stored in 10% buffered formalin. Stomach contents were then removed, sorted to the lowest taxonomic level possible (depending on the digestive state), enumerated, and weighed. Food matter that was too digested to be identified to any taxon was categorized

under "unidentified". Because fish were collected via rotary screw trap, fish were often found dead for an unknown period of time making a more detailed assessment of feeding success uncertain. A total of twenty-one samples had empty or damaged stomachs and were removed from further diet analysis.

Data analysis

We used ordinary least squares (OLS) linear regression to confirm that there was a strong relationship between fish age and size, and that the relationship is linear for the size range evaluated in this study. We subsequently used a generalized linear mixed model (GLMM) to evaluate if G and hatch date for Delta Smelt vary by region of capture. The regions considered were Cache Slough, Sacramento Deep Water Ship Channel, low salinity zone, lower Sacramento River, and the Yolo Bypass (Fig 1). Two GLMMs were fitted, one with G as the response variable, and another with hatch date as the response variable. For both GLMMs, region was included as a dummy fixed effect with Cache Slough as a baseline, and to account for the unequal representation of each region by year, year was added as a random effect. All models were fit using either the base package (OLS) or lme4 package (GLMM) in R with identity link and Gaussian error distribution [52,53]. Pairwise differences of G and hatch date between regions were evaluated using Tukey pairwise comparison test under the multcomp R package [54] with $\alpha = 0.05$ and Bonferroni-Holm correction.

We summarized the diet composition information by calculating the frequency of occurrence, percent by number, and percent by weight for each prey taxon. The prey food taxa are then ranked by their index of relative importance (IRI) [55], calculated as follows:

$$IRI = (N + W)(O)$$

Where *N* is the percent by number, *W* is the percent by weight, and *O* is the frequency of occurrence.

Because water temperature is a well-known factor affecting spawning activity and growth [56], we also examined water temperature data collected at the YBFMP rotary screw trap location, a location in the lower Sacramento River region near Rio Vista (38° 9' 36.576" N, 121° 41' 7.08" W), and a location near the confluence between Sacramento and San Joaquin Rivers (38° 2' 35.16" N, 121° 55' 8.292" W) during the Delta Smelt spawning period (February to May) for the study period (2010–2016). Continuous water temperature data at the YBFMP rotary screw trap location was collected using HOBO Pro v2 Water Temperature Data Logger (Onset Corp), while temperature data from the lower Sacramento River and Sacramento-San Joaquin Rivers confluence was collected using YSI-6600 V2 multi-parameter Water Quality Sonde. Using daily average water temperature data, we calculated for each year and station the Delta Smelt spawning window length (number of days when average temperature is between 15 and 20°C) [56,57], median day of year for the spawning window, and the February-May mean temperature.

Results

Catch pattern

A total of 369 Delta Smelt were captured by the YBFMP rotary screw trap at the Yolo Bypass Toe Drain between 2010 and 2016, of which 68 were juveniles and genetically confirmed to be pure (non-hybridized) Delta Smelt. In contrast to the rest of the San Francisco Estuary, we observed a higher number of Delta Smelt in the Yolo Bypass in recent years (2010–2016) relative to the late 1990s and early 2000s (Fig 2). Juvenile Delta Smelt in the Yolo Bypass also



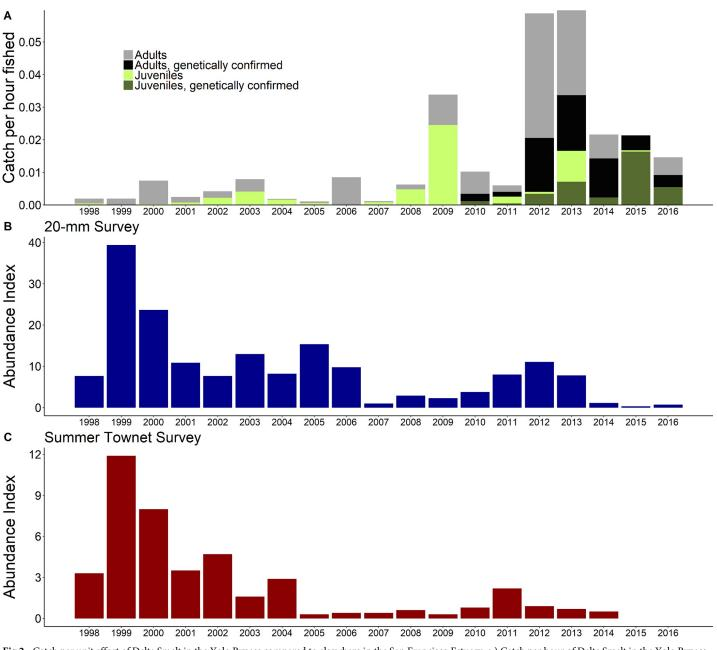


Fig 2. Catch per unit effort of Delta Smelt in the Yolo Bypass compared to elsewhere in the San Francisco Estuary: a.) Catch per hour of Delta Smelt in the Yolo Bypass rotary screw trap sorted by calendar year, life stage, and whether fish was genetically confirmed as Delta Smelt. b.) Abundance index from the 20-mm Survey [45]. c.) Abundance index from the Summer Townet Survey [43].

https://doi.org/10.1371/journal.pone.0208084.g002

seemed to be larger in size during the late summer compared to elsewhere in the San Francisco Estuary (Fig 3). It is important to note however, that the YBFMP does not count or measure fish smaller than 25 mm fork length, and typically cease their sampling at the end of June. When considering only fish longer or equal to 25 mm fork length in the months of May and June for the study period (2010–2016), the juvenile Delta Smelt found in the 20-mm Survey, Summer Townet Survey, and the YBFMP had fork length (mean ±SD) of 29.5 ±4.7, 33.8 ±6.5, and 37.5 ±6.2 mm, respectively.

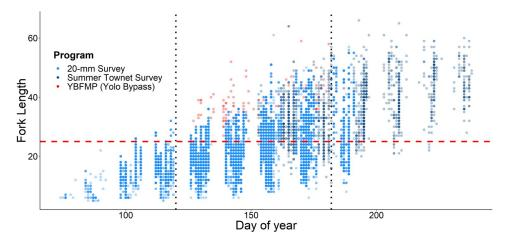


Fig 3. Comparison of juvenile Delta Smelt size between the Yolo Bypass (red) and elsewhere in the San Francisco Estuary (from 20-mm Larval Survey in light blue, from Summer Townet Survey in dark blue). Note that the YBFMP does not record fish with fork length under 25 mm. Red dashed line represents the 25 mm fork length lower limit cutoff for the YBFMP. Areas between the vertical black dotted lines represent the months of May and June, the months of focus for this study.

https://doi.org/10.1371/journal.pone.0208084.g003

Growth and hatch date

All genetically confirmed juvenile Delta Smelt from the Yolo Bypass and 307 juvenile Delta Smelt collected by the Summer Townet Survey were examined for daily age and growth rate and hatch date. Overall APE for multiple age readings of all Delta Smelt otoliths was 2.4%, corresponding to mean daily age difference of 4 days. We found a positive linear relationship between age and length (Fig 4; $R^2 = 0.68$, p < 0.001). Null results from the OLS regression relating G and age provided further evidence that growth for juvenile Delta Smelt in this study is linear ($R^2 < 0.01$, p = 0.26).

GLMM results indicated that G varies across regions but with a considerable amount of overlap (Fig 5, Table 2). Tukey pairwise comparison test for G was significant only for two out of ten regional comparisons (p < 0.05): Yolo Bypass and Sacramento Deep Water Ship Channel, and Yolo Bypass and lower Sacramento River. Yolo Bypass showed higher G for both cases (Fig 6A). GLMM and Tukey test for hatch date found significant differences for five out of ten pairwise comparisons among regions (p < 0.01): Lower Sacramento River and Cache Slough region, lower Sacramento River and Sacramento Deep Water Ship Channel, lower Sacramento River and Yolo Bypass and the low salinity zone. Fish found in the lower Sacramento River were born later compared to those in the Cache Slough region, Sacramento Deep Water Ship Channel, and Yolo Bypass (Fig 6B).

Diet composition

Out of the 63 Yolo Bypass samples processed for diet analysis, 21 had empty or broken stomachs and were removed from further diet analysis. The calanoid copepod *Pseudodiaptomus forbesi* was the main prey item consumed by Delta Smelt in the Yolo Bypass in terms of numbers (84.34% of total prey item count), weight (73.95% of total weight), and frequency of occurrence (83.33% of analyzed samples). As expected based on their high count, weight proportion, and occurrence in the diet of Delta Smelt, *Pseudodiaptomus forbesi* had the highest index of relative importance with a value of over 13,000 (Table 3). The calanoid copepod *Sinocalanus*

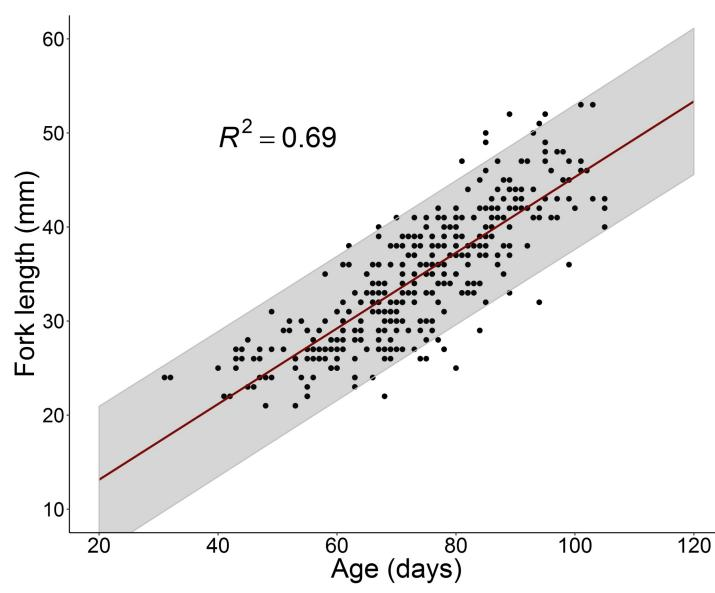


Fig 4. OLS regression results demonstrating the linear relationship between fish age and length in our dataset. Each dot represents a single individual fish and shaded region represent the 95% prediction interval of the regression model.

https://doi.org/10.1371/journal.pone.0208084.g004

doerrii had the second highest index of relative importance with a value of 964.2, and the cyclopoid copepod *Acanthocyclops* spp. had the third highest with a value of 29.1.

Water temperature comparison

Throughout the study period (2010–2016), the Yolo Bypass Toe Drain experienced higher temperatures relative to the lower Sacramento River and the Sacramento-San Joaquin Rivers confluence during the spawning months of Delta Smelt, that is between February and May (Table 4). Delta Smelt spawning window comparison among the Yolo Bypass Toe Drain, the lower Sacramento River, and the Sacramento-San Joaquin Rivers confluence also suggested that the Delta Smelt in the Yolo Bypass Toe Drain would have an earlier and shorter spawning period.

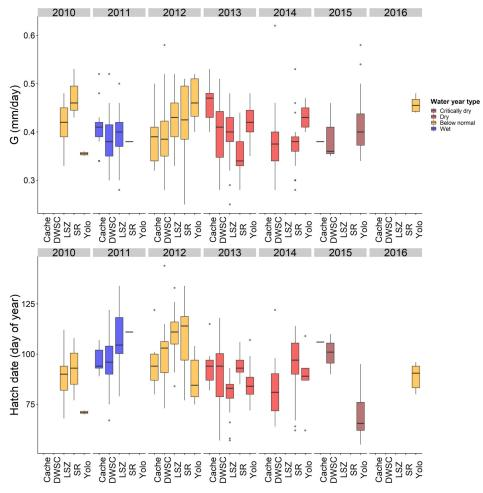


Fig 5. Box plots showing G (individual growth rate) and hatch date for juvenile Delta Smelt used in this study by region and year. Color indicates the water year classification for the year (e.g. critically dry, dry, wet, etc.). Region codes are as follows: Cache = Cache Slough region, DWSC = Sacramento Deep Water Ship Channel, LSZ = low salinity zone, SR = Sacramento River, Yolo = Yolo Bypass.

https://doi.org/10.1371/journal.pone.0208084.g005

Table 2. Parameter estimates for the GLMMs used to evaluate if G and hatch date for Delta Smelt vary by region of capture.Cache = Cache Slough region,DWSC = Sacramento Deep Water Ship Channel, LSZ = low salinity zone, SR = Sacramento River, Yolo = Yolo Bypass.

Model	Par	ameter	Estimate (standard deviation)	Standard error	
G (individual growth rate)	Fixed effects	Intercept (Cache)	0.414	0.010	
		DWSC	-0.023	0.011	
		LSZ	-0.008	0.010	
		SR	-0.026	0.013	
		Yolo	0.009	0.012	
	Random effect	Intercept (year)	3.57 x 10 ⁻⁵ (0.006)		
Hatch date	Fixed effects	Intercept (Cache)	89.125	3.989	
		DWSC	1.120	2.581	
		LSZ	4.021	2.536	
		SR	9.966	3.172	
		Yolo	-6.307	3.172	
	Random effect	Intercept (year)	69.93 (8.363)		

https://doi.org/10.1371/journal.pone.0208084.t002



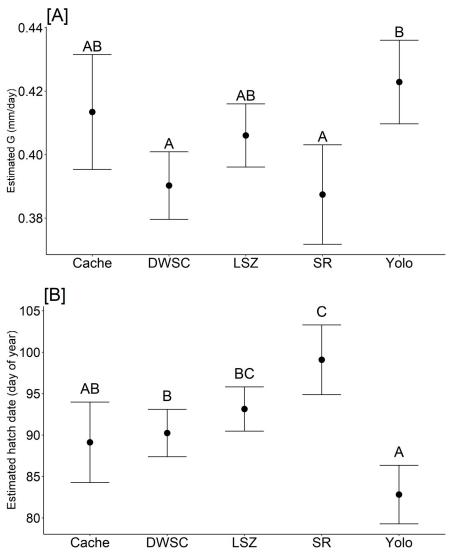


Fig 6. Estimated mean a.) individual growth rate and b.) hatch date by region based on our GLMM. Error bars are the 95% confidence intervals for each region. Letters above error bars denote grouping with significant differences at α = 0.05 after Bonferroni-Holm correction (e.g. A and B regional difference was statistically significant, and as such regions labeled AB were not statistically different from regions labeled as either A or B). Region codes are as follows: Cache = Cache Slough region, DWSC = Sacramento Deep Water Ship Channel, LSZ = low salinity zone, SR = Sacramento River, Yolo = Yolo Bypass.

https://doi.org/10.1371/journal.pone.0208084.g006

Table 3. Summary of diet composition information from juvenile Delta Smelt collected in the Yolo Bypass Toe Drain (N = 42). %N is percent of prey taxon by number, %W is percent of prey taxon by weight, %FO is frequency of occurrence, and IRI is index of relative importance.

Prey taxon	Count	Weight (g)	%N	%W	%FO	IRI
Pseudodiaptomus forbesi	1,201	0.018	84.34	73.95	83.33	13190.79
Sinocalanus doerrii	124	3.0×10^{-3}	8.71	12.61	45.24	964.16
Unidentified	12	2.3×10^{-3}	0.84	9.66	28.57	300.19
Acanthocyclops spp.	40	3.0 x 10 ⁻⁴	2.81	1.26	7.14	29.07
Diaptomidae	15	4.0 x 10 ⁻⁴	1.05	1.68	4.76	13.02
Ceriodaphnia spp.	10	0	0.70	0	11.90	8.36
Daphnia spp.	4	$1.0 \ge 10^{-4}$	0.28	0.42	4.76	3.34

https://doi.org/10.1371/journal.pone.0208084.t003



Table 4. Summary of February-May Delta Smelt-relevant temperature metrics comparing the Yolo Bypass Toe Drain, lower Sacramento River near the city of Rio Vista, and the confluence between Sacramento and San Joaquin Rivers (Sac-SJR confluence) for the duration of the study period. Values shown are mean temperature from February to May for each year, the number of spawning days available for Delta Smelt for each period based on temperature (15–20°C), and the median day of year for each spawning period (where January 1st = 1).

Year	February-May mean temperature (°C), with standard deviation in parenthesis			Number of spawning days available			Median day of year for spawning period		
	Yolo Bypass	Lower Sacramento River	Sac-SJR confluence	Yolo Bypass	Lower Sacramento River	Sac-SJR confluence	Yolo Bypass	Lower Sacramento River	Sac-SJR confluence
2010	15.63 (2.87)	14.20 (2.10)	13.69 (2.12)	63	52	38	114	125.5	130
2011	14.28 (4.28)	12.58 (2.50)	12.98 (2.57)	23	29	38	138	133	129.5
2012	15.35 (4.05)	14.41 (3.31)	13.99 (3.12)	18	41	44	102.5	130	130.5
2013	16.69 (3.89)	15.38 (3.63)	14.90 (3.23)	50	58	59	98.5	112.5	119
2014	17.36 (3.59)	16.34 (3.25)	15.70 (2.79)	46	49	68	89.5	109	108.5
2015	17.49 (2.57)	16.71 (2.57)	15.64 (1.83)	76	78	77	95.5	108.5	113
2016	17.37 (3.63)	15.37 (3.04)	15.42 (2.51)	48	56	57	92.5	120.5	119

https://doi.org/10.1371/journal.pone.0208084.t004

Discussion

With the onset of climate change and an increasing demand for freshwater resources, the role that floodplain wetlands play in providing nursery habitat for declining species may be larger than ever. In California, extreme hydrological events such as severe droughts or flooding are increasing due to climate change and are likely to further impact threatened and endangered species [22,58]. Our study in the Yolo Bypass occurred during a period of extreme hydrologic variability. High precipitation in winter 2011 caused significant inundation of the Yolo Bypass floodplain, followed by unprecedented drought conditions from 2012 to 2016 (S2 Fig) [29]. The overall Delta Smelt population abundance increased in 2011, but collapsed to all-time lows after 2014 (Fig 2). Despite the decline of Delta Smelt abundance elsewhere in the estuary [28,29], adult and juvenile Delta Smelt were observed in the Yolo Bypass in greater numbers during the drought than had been previously documented (Fig 2). Moreover, Delta Smelt in the Yolo Bypass fed on abundant, high quality prey, exhibited rapid growth and hatched earlier than fish found in other habitats. Our results suggest the freshwater tidal wetlands in the Yolo Bypass may provide refugium for the population during drought conditions and function as a critical nursery habitat for Delta Smelt.

The relatively high abundance and growth rates of Delta Smelt in the Yolo Bypass during recent years can be attributed to a combination of at least three factors: 1) high food density, 2) high turbidity, and 3) moderate temperature. First, calanoid copepod density from 2011–2014 was consistently higher in the Yolo Bypass than in the Sacramento River [16]. Calanoid copepods, including *Pseudodiaptomus forbesi* are the preferred prey for Delta Smelt [34], and dominated the diet composition of fish in our study. Higher availability in prey abundance has been shown to improve the growth and survival of Delta Smelt [59,60,61]. Second, Secchi depth values in the Yolo Bypass were typically within the optimal range for Delta Smelt (0.1–0.3 meters) year-round [39,40]. Turbidity is a key predictor of Delta Smelt occurrence for all life stages in the wild [43,45,62,63] and an important factor for feeding success in Delta Smelt [64,65]. Declining turbidity throughout the upper SFE has also been linked to declining catch of Delta Smelt in monitoring surveys [66,67]. Third, the Yolo Bypass also experienced slightly warmer

temperature between February and May relative to other regions of the estuary (Table 4), but so far, these temperatures have remained within the physiological limits of the species to support rapid growth [68]. The elevated temperature observed in the Yolo Bypass is likely due to the high residence time and shallow bathymetry of the region [17,39,40].

The physical habitat attributes of capture locations may also explain the spatial variability in growth along the SFE. Juvenile Delta Smelt caught in wider and deeper channels (Sacramento River and Sacramento Deep Water Ship Channel) exhibited slower growth than fish found in Suisun Bay and small tidal sloughs (Cache Slough, Yolo Bypass). Cache Slough, Yolo Bypass, and Suisun Bay are fringed with tidal marsh habitats while the Sacramento Deep Water Ship Channel and Sacramento River are highly modified, dredged channels with shorelines reinforced with rip-rap. Zooplankton abundance in areas disconnected from tidal marsh would likely be driven by in-situ production, while habitats connected to tidal marsh may receive additional zooplankton inputs from marsh-derived productivity during ebb tides [69].

The Yolo Bypass adds to the environmental heterogeneity within the SFE and thus may promote greater demographic life history diversity. For example, due to the shallow backwater nature of the Yolo Bypass, water temperature warmed earlier in this region. This may provide the Delta Smelt population as a whole a broader spawning period, as hatch dates were consistently earlier in the Yolo Bypass relative to other locations in the SFE. Female Delta Smelt have been documented to produce multiple clutches of eggs within a season with a relatively short refractory period, and number of egg clutches is a key factor in the total egg production for the species [70]. Thus, habitats that prolong the period of time when temperatures are optimal for spawning and hatching may facilitate higher production of cohorts within a season, providing population resilience.

Despite the potential benefits that the Yolo Bypass may offer Delta Smelt, uncertainties remain regarding its future use by the species. For example, a number of invasive species have increased in abundance within the San Francisco Estuary [71,72]. Mississippi Silverside (*Menidia audens*), a small introduced fish species and predator of larval Delta Smelt [73], has been increasing in number throughout the littoral habitat of the Sacramento-San Joaquin Delta [74] and is now one of the most common fish species encountered in the Yolo Bypass [39,40]. Wakasagi (*Hypomesus nipponensis*), a congener to Delta Smelt introduced from Japan, has also been observed more frequently in the Yolo Bypass in the past few years [50]. Though hybridization between the two species is rare and appears to be unidirectional towards Wakasagi [48,50], it may lead to wasted reproductive efforts for Delta Smelt. Lastly, while juvenile Delta Smelt can tolerate up to 27–28°C in a laboratory setting [75] and up to 25°C in the field [43], adult Delta Smelt seem to require a lower optimal temperature for long-term survival and spawning [75,76]. Future warming of the Yolo Bypass due to climate change may shorten the maturation and spawning windows of Delta Smelt in the spring and exclude the species from the region entirely in from late-spring to fall [16,56].

Unlike other native fish species in the San Francisco Estuary that utilize inundated floodplain habitat [10,13], Delta Smelt does not appear to use the Yolo Bypass when flood events occur. Instead, Delta Smelt seem to occupy habitat further downstream in the Estuary during periods of high flow [46] and showed greatest use of the Yolo Bypass during dry periods when it exists primarily as a tidal slough. The Yolo Bypass acts as a unique habitat for Delta Smelt that produces distinct hatch date cohorts and provides high growth nursery habitat, which collectively may promote population resilience for this endangered species. However, our results also indicate that no single region or habitat provided the best rearing opportunity for juvenile Delta Smelt across different years with different climatic conditions. A complex mosaic of habitats that incorporates floodplain-tidal slough environment such as the Yolo Bypass will likely be needed to promote the life history diversity and resiliency of this declining estuarine fish species.

Supporting information

S1 Fig. Map of the upper San Francisco Estuary showing the locations where Delta Smelt were sampled and caught in between June and August for each year from 2010 to 2016 by the California Department of Fish and Wildlife's Summer Townet Survey (Yolo Bypass rotary screw trap catch not shown).

(DOCX)

S2 Fig. Estimated volume of freshwater inflow into the Sacramento-San Joaquin Delta in cubic meter per second for all water years between 2010 and 2016 (for methods, see: https://www.water.ca.gov/Programs/Environmental-Services/Compliance-Monitoring-And-Assessment/Dayflow-Data). Water year in California begins in October and ends in September. For example, water year 2010 begins in October 2009 and ends in September 2010. (DOCX)

S1 Dataset. Juvenile Delta Smelt size, growth, and age data from 2010 to 2016 for five regions within the San Francisco Estuary. Region codes are as follows: Cache = Cache Slough region, DWSC = Sacramento Deep Water Ship Channel, LSZ = low salinity zone, SR = Sacramento River, Yolo = Yolo Bypass. (CSV)

S2 Dataset. Diet data from juvenile Delta Smelt collected at the Yolo Bypass Toe Drain from 2010 to 2015. Weight is measured in grams. (CSV)

Acknowledgments

This work was conducted under the auspices of the Interagency Ecological Program (IEP) for the San Francisco Estuary. We thank past and present staff members of the YBFMP for their help with the field collection, including (but not limited to) Jared Frantzich, Jeremy Agundes, Mary Jade Farruggia, and Pascale Goertler. We also thank the California Department of Fish and Wildlife for providing additional fish collection for the study. We are grateful to Brian Healey and Mackenzie Gilliam for their help with otolith preparation and aging. Gut content (diet) identification was conducted by the University of Washington Wetland Ecosystem Team in collaboration with the California Department of Water Resources under California Department of Water Resources Contract #4600010863. Special thanks to Brian Schreier and J. Louise Conrad for facilitating the study and for their general support. Larry Brown, Felipe La Luz, Lauren Damon, Melinda Baerwald, Flora Luo, Ted Sommer, Denise Barnard, Brendan Ebner, and one anonymous reviewer provided helpful comments that improved the manuscript. Funding to JH was provided by the California Department of Water Resources Contract #4600011145, the California Department of Fish and Wildlife Contract #D1583004 and Proposition 1 Grant from California Department of Fish and Wildlife Contract #P1696005. Funding to AB and AJF was provided by the California Department of Water Resources Contract #4600011066. The findings and conclusions in this article are those of the authors and do not necessarily represent the views of their respective organizations.

Author Contributions

Conceptualization: Brian Mahardja, James A. Hobbs, Naoaki Ikemiyagi. **Data curation:** James A. Hobbs, Naoaki Ikemiyagi. **Formal analysis:** Brian Mahardja. Funding acquisition: Brian Mahardja, James A. Hobbs, Naoaki Ikemiyagi, Amanda J. Finger.

Investigation: Brian Mahardja, James A. Hobbs, Naoaki Ikemiyagi, Alyssa Benjamin.

Methodology: James A. Hobbs, Alyssa Benjamin, Amanda J. Finger.

Project administration: James A. Hobbs.

Resources: Naoaki Ikemiyagi.

Validation: James A. Hobbs, Alyssa Benjamin.

Visualization: Brian Mahardja.

Writing – original draft: Brian Mahardja.

Writing – review & editing: James A. Hobbs, Naoaki Ikemiyagi, Alyssa Benjamin, Amanda J. Finger.

References

- Vannote RL, Minshall GW, Cummins KW, Sedell JR, Cushing CE. The river continuum concept. Canadian Journal of Fisheries and Aquatic Sciences. 1979; 37: 130–137. https://doi.org/10.1139/f80-017
- Junk WJ, Bayley PB, Sparks RE. The flood pulse concept in river-floodplain systems. In: Dodge DP, editor. Proceedings of the international large river symposium. Canadian Special Publication of Fisheries and Aquatic Sciences 106. Ontario: Canadian Government Publishing Center; 1989. pp. 110–127.
- Bayley PB. The flood pulse advantage and the restoration of river-floodplain systems. River Research and Applications. 1991; 6: 75–86. https://doi.org/10.1002/rrr.3450060203
- Opperman JJ, Luster R, McKenney BA, Roberts M, Meadows AW. Ecologically functional floodplains: connectivity, flow regime, and scale. Journal of the American Water Resources Association. 2010; 46: 211–226. https://doi.org/10.1111/j.1752-1688.2010.00426.x
- 5. Bernal B, Mitsch WJ. Comparing carbon sequestration in temperate freshwater wetland communities. Global Change Biology. 2012; 18: 1636–1647. https://doi.org/10.1111/j.1365-2486.2011.02619.x
- Selwood KE, Thomson JR, Clarke RH, McGeoch MA, Mac Nally R. Resistance and resilience of terrestrial birds in drying climates: do floodplains provide drought refugia? Global Ecology and Biogeography. 2015; 24: 838–848. https://doi.org/10.1111/geb.12305
- Arthington AH, Godfrey PC, Pearson RG, Karim F, Wallace J. Biodiversity values of remnant freshwater floodplain lagoons in agricultural catchments: evidence for fish of the Wet Tropics bioregion, northern Australia. Aquatic Conservation: Marine and Freshwater Ecosystems. 2015; 25: 336–352. <u>https://doi.org/10.1002/agc.2489</u>
- Peterson MS. A conceptual view of environment-habitat-production linkages in tidal river estuaries. Reviews in Fisheries Science. 2003; 11(4): 291–313. https://doi.org/10.1080/10641260390255844
- Sheaves M. Consequences of ecological connectivity: the coastal ecosystem mosaic. Marine Ecology Progress Series. 2009; 391: 107–115. https://doi.org/10.3354/meps08121
- Sommer T, Baxter R, Herbold B. Resilience of Splittail in the Sacramento-San Joaquin Estuary. Transactions of the American Fisheries Society. 1997; 126: 961–976. https://doi.org/10.1577/1548-8659 (1997)126<0961:ROSITS>2.3.CO;2
- King AJ, Humphries P, Lake PS. Fish recruitment on floodplains: the roles of patterns of flooding and life history characteristics. Canadian Journal of Fisheries and Aquatic Sciences. 2003; 60: 773–786. https://doi.org/10.1139/f03-057
- Davis B, Johnston R, Baker R, Sheaves M. Fish utilisation of wetland nurseries with complex hydrological connectivity. PLoS ONE. 2012; 7(11): e49107. <u>https://doi.org/10.1371/journal.pone.0049107</u> PMID: 23152857
- Sommer TR, Nobriga ML, Harrell WC, Batham W, Kimmerer WJ. Floodplain rearing of juvenile chinook salmon: evidence of enhanced growth and survival. Canadian Journal of Fisheries and Aquatic Sciences. 2001; 58: 325–333. https://doi.org/10.1139/cjfas-58-2-325
- Sheaves M, Baker R, Nagelkerken I, Connolly RM. True value of estuarine and coastal nurseries for fish: incorporating complexity and dynamics. Estuaries and Coasts. 2015; 38(2): 404–414. <u>https://doi.org/10.1007/s12237-014-9846-x</u>

- Takata L, Sommer TR, Conrad JL, Schreier BM. Rearing and migration of juvenile Chinook salmon (*Oncorhynchus tshawytscha*) in a large river floodplain. Environmental Biology of Fishes. 2017; 9: 1105–1120. https://doi.org/10.1007/s10641-017-0631-0
- Frantzich J, Sommer T, Schreier B. Physical and biological responses to flow in a tidal freshwater slough complex. San Francisco Estuary and Watershed Science. 2018; 16:1. Available from: https://escholarship.org/uc/item/6s50h3fb
- Goertler PAL, Sommer TR, Satterthwaite WH, Schreier BM. Seasonal floodplain-tidal slough complex supports size variation for juvenile Chinook salmon (*Oncorhynchus tshawytscha*). Ecology of Freshwater Fish. 2017; 00: 1–14. https://doi.org/10.1111/eff.12372
- Kingsford RT. Ecological impacts of dams, water diversions and river management on floodplain wetlands in Australia. Austral Ecology. 2000; 25: 109–127. https://doi.org/10.1046/j.1442-9993.2000. 01036.x
- Tockner K, Stanford JA. Riverine flood plains: present state and future trends. Environmental Conservation. 2002; 29(3): 308–330. https://doi.org/10.1017/S037689290200022X
- Culliton TJ, Warren MA, Goodspeed TR, Remer DG, Blackwell CM, McDonough JJI. The second report of a coastal trends series: 50 years of population change along the nation's coasts 1960–2010. Rockville: U.S. Department of Commerce, National Oceanic and Atmospheric Administration; 1990.
- Holland AF, Sanger DM, Gawle CP, Lerberg SB, Santiago MS, Riekerk GHM, et al. Linkages between tidal creek ecosystems and the landscape and demographic attributes of their watersheds. Journal of Experimental Marine Biology and Ecology. 2004; 298: 151–178. <u>https://doi.org/10.1016/S0022-0981</u> (03)00357-5
- Diffenbaugh NS, Swain DL, Touma D. Anthropogenic warming has increased drought risk in California. Proceedings of the National Academy of Sciences. 2015; 112(13): 3931–3936. https://doi.org/10.1073/ pnas.1422385112 PMID: 25733875
- 23. Atwater BF. Ancient processes at the site of southern San Francisco Bay, movement of the crust and changes in sea level. In: Conomos TJ, editor. San Francisco Bay: the urbanized estuary: investigations into the Natural History of San Francisco Bay and Delta with reference to the influence of man. San Francisco: Pacific Division/American Association for the Advancement of Science; 1979. pp. 31–45.
- Herbold B, Baltz DM, Brown L, Grossinger R, Kimmerer W, Lehman P, et al. The role of tidal marsh restoration in fish management in the San Francisco Estuary. San Francisco Estuary and Watershed Science. 2014; 12:1. Available from: https://escholarship.org/uc/item/1147j4nz
- 25. Whipple AA, Grossinger RM, Rankin D, Stanford B, Askevold RA. Sacramento–San Joaquin Delta historical ecology investigation: exploring pattern and process. Richmond: San Francisco Estuary Institute–Aquatic Science Center. Available from: http://www.sfei.org/DeltaHEStudy
- Cloern JE, Robinson A, Richey A, Grenier L, Grossinger R, Boyer KE, et al. Primary production in the Delta: then and now. San Francisco Estuary and Watershed Science. 2016; 14:3. Available from: http://escholarship.org/uc/item/8fq0n5gx
- Sommer T, Armor C, Baxter R, Breuer R, Brown L, Chotkowski M, et al. The collapse of pelagic fishes in the upper San Francisco Estuary. Fisheries. 2007; 32: 270–277. https://doi.org/10.1577/1548-8446 (2007)32[270:TCOPFI]2.0.CO;2
- Thomson JR, Kimmerer WJ, Brown LR, Newman KB, Mac Nally R, Bennett WA, et al. Bayesian change point analysis of abundance trends for pelagic fishes in the upper San Francisco Estuary. Ecological Applications. 2010; 20: 1431–1448. https://doi.org/10.1890/09-0998.1 PMID: 20666259
- Moyle PB, Brown LR, Durand JR, Hobbs JA. Delta Smelt: Life History and Decline of a Once-Abundant Species in the San Francisco Estuary. San Francisco Estuary and Watershed Science. 2016; 14:2. Available from: http://escholarship.org/uc/item/09k9f76s
- Hobbs J, Moyle PB, Fangue N, Connon RE. Is extinction inevitable for Delta Smelt and Longfin Smelt? An opinion and recommendations for recovery. San Francisco Estuary and Watershed Science. 2017; 15:2. Available from: http://escholarship.org/uc/item/2k06n13x
- Hartman R, Sherman S. Tidal wetlands overview conceptual model. In: Sherman S, Hartman R, Contreras D, editors. Effects of tidal wetland restoration on fish: a suite of conceptual models. Interagency Ecological Program Technical Report 91. Sacramento: California Department of Water Resources. pp. 1–50.
- Geach C, Suria J, Jones G. Delta Smelt. In: Sherman S, Hartman R, Contreras D, editors. Effects of tidal wetland restoration on fish: a suite of conceptual models. Interagency Ecological Program Technical Report 91. Sacramento: California Department of Water Resources; 2017. pp. 259–304.
- Hobbs JA, Bennett WA, Burton JE. Assessing nursery habitat quality for native smelts (Osmeridae) in the low-salinity zone of the San Francisco estuary. Journal of Fish Biology. 2006; 69(3): 907–922. https://doi.org/10.1111/j.1095-8649.2006.01176.x

- Slater SB, Baxter RD. Diet, prey selection, and body condition of age-0 Delta Smelt, *Hypomesus transpacificus*, in the Upper San Francisco Estuary. San Francisco Estuary and Watershed Science. 2014; 12(3). Available from: https://escholarship.org/uc/item/52k878sb
- Hammock BG, Hobbs JA, Slater SB, Acuña S, Teh S. Contaminant and food limitation stress in an endangered estuarine fish. Science of the Total Environment. 2015; 532: 316–326. <u>https://doi.org/10.1016/j.scitotenv.2015.06.018 PMID: 26081734</u>
- Hammock BG, Slater SB, Baxter RD, Fangue NA, Cocherell D, Hennessy A, et al. Foraging and metabolic consequences of semi-anadromy for an endangered estuarine fish. PLoS ONE. 2017; 12(3): e0173497. https://doi.org/10.1371/journal.pone.0173497 PMID: 28291808
- Schemel LE, Sommer TR, Muller-Solger AB, Harrell WC. Hydrologic variability, water chemistry, and phytoplankton biomass in a large floodplain of the Sacramento River, CA, U.S.A. Hydrobiologia. 2004; 513: 129–139. https://doi.org/10.1023/B:hydr.0000018178.85404.1c
- Morgan-King TL, Schoellhamer DH. Suspended-Sediment Flux and Retention in a Backwater Tidal Slough Complex near the Landward Boundary of an Estuary. Estuaries and Coasts. 2013; 36: 300– 318. https://doi.org/10.1007/s12237-012-9574-z
- Ikemiyagi N, Tung A, Frantzich J, Mahardja B, Schreier B. 2013–2014 Yolo Bypass fisheries monitoring status and trends report. Interagency Ecological Program Newsletter. 2015; 28(2): 16–24. Available from: https://www.water.ca.gov/Programs/Environmental-Services/Interagency-Ecological-Program
- Mahardja B, Ikemiyagi N, Farruggia MJ, Agundes J, Frantzich J, Schreier B. 2014–2015 Yolo Bypass fisheries monitoring status and trends report. Interagency Ecological Program Newsletter. 2016; 29(2): 32–40. Available from: https://www.water.ca.gov/Programs/Environmental-Services/Interagency-Ecological-Program
- Interagency Ecological Program (IEP), Schreier B, Davis B, Ikemiyagi N. Interagency Ecological Program: Fish catch and water quality data from the Sacramento River floodplain and tidal slough, collected by the Yolo Bypass Fish Monitoring Program, 1998–2018; 2018 [cited 2018 Oct 17]. Database: Environmental Data Initiative [Internet]. Available from: <u>https://doi.org/10.6073/pasta/</u> 0ab359bec7b752c1f68621f5e1768eb0
- 42. Mahardja B, Ikemiyagi N, Schreier B. Evidence for increased utilization of the Yolo Bypass by Delta Smelt. Interagency Ecological Program Newsletter. 2015; 28(1): 13–18. Available from: https://www.water.ca.gov/Programs/Environmental-Services/Interagency-Ecological-Program
- 43. Nobriga ML, Sommer TR, Feyrer F, Fleming K. Long-term trends in summertime habitat suitability for Delta Smelt, *Hypomesus transpacificus*. San Francisco Estuary and Watershed Science. 2008; 6:1. Available from: http://escholarship.org/uc/item/5xd3q8tx
- 44. Storm-Suke A, Dempson JB, Caron F, Power M. Effects of formalin and ethanol preservation on otolith δ¹⁸O stable isotope signatures. Rapid Communications in Mass Spectrometry. 2007; 21(4): 503–508. https://doi.org/10.1002/rcm.2850 PMID: 17245794
- 45. White J, Baxter R. 2016 status and trends report for pelagic fishes of the upper San Francisco Estuary. Interagency Ecological Program Newsletter. 2017; 30(2): 3–11. Available from: https://www.water.ca. gov/Programs/Environmental-Services/Interagency-Ecological-Program
- 46. Sommer T, Mejia F. A place to call home: a synthesis of Delta Smelt habitat in the upper San Francisco Estuary. San Francisco Estuary and Watershed Science. 2013; 11:2. Available from: http://www. escholarship.org/uc/item/32c8t244
- Sommer T, Mejia FH, Nobriga ML, Feyrer F, Grimaldo L. The Spawning Migration of Delta Smelt in the Upper San Francisco Estuary. San Francisco Estuary and Watershed Science. 2011; 9:2. Available from: http://escholarship.org/uc/item/86m0g5sz
- Fisch KM, Mahardja B, Burton RS, May B. Hybridization between delta smelt and two other species within the family Osmeridae in the San Francisco Bay-Delta. Conservation Genetics. 2014; 15: 489– 494. https://doi.org/10.1007/s10592-013-0555-y
- 49. Moyle PB. Inland fishes of California: revised and expanded. Berkeley: University of California Press; 2002.
- Benjamin A, Saglam IK, Mahardja B, Hobbs J, Hung T-C, Finger AJ. Use of single nucleotide polymorphisms identifies backcrossing and species misidentifications among three San Francisco Estuary osmerids. Conservation Genetics. 2018; 19(3): 701–712. https://doi.org/10.1007/s10592-018-1048-9
- Hobbs JA, Bennett WA, Burton JE, Baskerville-Bridges B. Modification of the biological intercept model to account for ontogenetic effects in laboratory-reared Delta Smelt (*Hypomesus transpacificus*). Fishery Bulletin. 2007; 105: 30–38.
- R Core Team. R: A language and environment for statistical computing. R Foundation for Statistical Computing. 2016; Available: https://www.R-project.org/
- Bates D, Maechler M, Bolker B, Walker S. Fitting linear mixed-effects models using Ime4. Journal of Statistical Software. 2015; 67: 1–48. https://doi.org/10.18637/jss.v067.i01

- Hothorn T, Bretz F, Westfall P. Simultaneous inference in general parametric models. Biometrical Journal. 2008; 50: 346–363. https://doi.org/10.1002/bimj.200810425 PMID: 18481363
- Chipps SR, Garvey JE. Assessment of diets and feeding patterns. In: Guy CS, Brown ML, editors. Analysis and interpretation of freshwater fisheries data. Bethesda: American Fisheries Society; 2007. pp.
- 56. Brown LR, Komoroske LM, Wagner RW, Morgan-King T, May JT, Connon RE, et al. Coupled downscaled climate models and ecophysiological metrics forecast habitat compression for an endangered estuarine fish. PLoS ONE. 2016; 11: e0146724. <u>https://doi.org/10.1371/journal.pone.0146724</u> PMID: 26796147
- 57. Bennett WA. Critical assessment of the delta smelt population in the San Francisco Estuary, California. San Francisco Estuary and Watershed Science. 2005; 3:2. Available from: http://escholarship.org/uc/ item/0725n5vk
- Williams AP, Seager R, Abatzoglou JT, Cook BI, Smerdon JE, Cook ER. Contribution of anthropogenic warming to California drought during 2012–2014. Geophysical Research Letters. 2015; 42: 6819– 6828. https://doi.org/10.1002/2015gl064924
- Rose KA, Kimmerer WJ, Edwards KP, Bennett WA. Individual-based modeling of Delta Smelt population dynamics in the upper San Francisco Estuary: I. Model description and baseline results. Transactions of the American Fisheries Society. 2013; 142: 1238–1259. <u>https://doi.org/10.1080/00028487</u>. 2013.799518
- Rose KA, Kimmerer W J, Edwards KP, Bennett WA. Individual-based modeling of Delta Smelt population dynamics in the upper San Francisco Estuary: II. Alternative baselines and good versus bad years. Transactions of the American Fisheries Society. 2013; 142: 1260–1272. <u>https://doi.org/10.1080/ 00028487.2013.799519</u>
- Kimmerer WJ, Rose KA. Individual-based modeling of Delta Smelt population dynamics in the upper San Francisco Estuary III. Effects of entrainment mortality and changes in prey. Transactions of the American Fisheries Society. 2018; 147: 223–243. https://doi.org/10.1002/tafs.10015
- Feyrer F, Nobriga ML, Sommer TR. Multidecadal trends for three declining fish species: habitat patterns and mechanisms in the San Francisco Estuary, California, USA. Canadian Journal of Fisheries and Aquatic Sciences. 2007; 64: 723–734. https://doi.org/10.1139/f07-048
- Polansky L, Newman KB, Nobriga ML, Mitchell L. Spatiotemporal Models of an Estuarine Fish Species to Identify Patterns and Factors Impacting Their Distribution and Abundance. Estuaries and Coasts. 2017. https://doi.org/10.1007/s12237-017-0277-3
- 64. Baskerville-Bridges B, Lindberg JC, Doroshov SI. The effect of light intensity, alga concentration, and prey density on the feeding behavior of Delta Smelt larvae. In: Feyrer F, Brown LR, Brown RL, Orsi JJ, editors. Early life history of fishes in the San Francisco Estuary and Watershed. Bethesda: American Fisheries Society; 2004. pp. 219–227.
- Hasenbein M, Komoroske LM, Connon RE, Geist J, Fangue NA. Turbidity and Salinity Affect Feeding Performance and Physiological Stress in the Endangered Delta Smelt. Integrative and Comparative Biology. 2013; 53: 620–634. https://doi.org/10.1093/icb/ict082 PMID: 23922273
- Cloern JE, Jassby AD. Drivers of change in estuarine-coastal ecosystems: Discoveries from four decades of study in San Francisco Bay. Reviews of Geophysics. 2012; 50: RG4001. https://doi.org/10. 1029/2012RG000397
- Latour RJ. Explaining patterns of pelagic fish abundance in the Sacramento-San Joaquin Delta. Estuaries and Coasts. 2016; 39: 233–247. https://doi.org/10.1007/s12237-015-9968-9
- Jeffries KM, Connon RE, Davis BE, Komoroske LM, Britton MT, Sommer T, et al. Effects of high temperatures on threatened estuarine fishes during periods of extreme drought. The Journal of Experimental Biology. 2016; 219: 1705–1716. https://doi.org/10.1242/jeb.134528 PMID: 27252456
- Lehman PW, Mayr S, Mecum L, Enright C. The freshwater tidal wetland Liberty Island, CA was both a source and sink of inorganic and organic material to the San Francisco Estuary. Aquatic Ecology. 2010; 44: 359–372. https://doi.org/10.1007/s10452-009-9295-y
- 70. LaCava M, Fisch K, Nagel M, Lindberg J, May BP, Finger AJ. Spawning behavior of cultured Delta Smelt in a conservation hatchery. North American Journal of Aquaculture. 2015; 77(3): 255–266. https://doi.org/10.1080/15222055.2015.1007192
- Khanna S, Santos MJ, Hestir EL, Ustin SL. Plant community dynamics relative to the changing distribution of a highly invasive species, *Eichhornia crassipes*: a remote sensing perspective. Biological Invasions. 2012; 14(3): 717–733. https://doi.org/10.1007/s10530-011-0112-x
- Mahardja B, Farruggia MJ, Schreier B, Sommer T. Evidence of a Shift in the Littoral Fish Community of the Sacramento-San Joaquin Delta. PLoS ONE. 2017; 12: e0170683. https://doi.org/10.1371/journal. pone.0170683 PMID: 28118393

- **73.** Schreier BM, Baerwald MR, Conrad JL, Schumer G, May B. Examination of Predation on Early Life Stage Delta Smelt in the San Francisco Estuary Using DNA Diet Analysis. Transactions of the American Fisheries Society. 2016; 145: 723–733. https://doi.org/10.1080/00028487.2016.1152299
- 74. Mahardja B, Conrad JL, Lusher L, Schreier BM. Abundance Trends, Distribution, and Habitat Associations of the Invasive Mississippi Silverside (*Menidia audens*) in the Sacramento–San Joaquin Delta, California USA. San Francisco Estuary and Watershed Science. 2016; 14:1. Available from: <u>http://</u> escholarship.org/uc/item/55f0s462
- 75. Komoroske LM, Connon RE, Lindberg J, Cheng BS, Castillo G, Hasenbein M, et al. Ontogeny influences sensitivity to climate change stressors in an endangered fish. Conservation Physiology. 2014; 2: cou008. https://doi.org/10.1093/conphys/cou008 PMID: 27293629
- 76. Swanson C, Reid T, Young PS, Cech JJ Jr. Comparative environmental tolerances of threatened Delta Smelt (*Hypomesus transpacificus*) and introduced Wakasagi (*H. nipponensis*) in an altered California estuary. Oecologia. 2000; 123: 384–390. https://doi.org/10.1007/s004420051025 PMID: 28308593