



Article

Anthropogenic Pressure on Tree Species Diversity, Composition, and Growth of *Balanites aegyptiaca* in Dinder Biosphere Reserve, Sudan

Elmugheira M. I. Mohammed ^{1,2,*}, Elhag A. M. H. ³, Patrick A. Ndakidemi ¹ and Anna C. Treydte ^{1,4}

- Department of Sustainable Agriculture, Biodiversity Conservation and Ecosystem Management, School of Life Sciences and Bioengineering, The Nelson Mandela African Institution of Science and Technology, Arusha P.O. Box 447, Tanzania; patrick.ndakidemi@nm-aist.ac.tz (P.A.N.); anna.treydte@nm-aist.ac.tz (A.C.T.)
- Department of Forest Management Science, Faculty of Forest Science and Technology, University of Gezira, Wad Medani P.O. Box 20, Sudan
- Department of Basic Science, College of Natural Resources and Environmental Studies, University of Bahri, Ministry of Higher Education and Scientific Research, Khartoum North (Al-Kadaro District), Khartoum P.O. Box 1660, Sudan; remotesensing@gmail.com
- Ecology of Tropical Agricultural Systems, Hans-Ruthenberg Institute, University of Hohenheim, 70593 Stuttgart, Germany
- * Correspondence: elmugheira1984@gmail.com; Tel.: +25-56-2745-7090

Abstract: Anthropogenic disturbances, such as illegal harvesting and livestock browsing, often affect natural forests. However, the resulting tree species diversity, composition, and population structure have rarely been quantified. We assessed tree species diversity and importance value indices and, in particular, *Balanites aegyptiaca* (L.) Del. population structure, across 100 sample plots of 25 m \times 40 m in disturbed and non-disturbed sites at the Dinder Biosphere Reserve, Sudan, from April 2019 to April 2020. We found that the tree species diversity in non-disturbed sites was more than double that of disturbed sites (p < 0.001, T = 32.6), and seedlings and saplings comprised more than 72% of the entire tree population ($F_{2,48} = 116.4$, p = 0.034; $F_{2,48} = 163.2$, p = 0.021, respectively). The tree density of *B. aegyptiaca* in the disturbed site was less than half that of the non-disturbed site (p = 0.018, T = 2.6). *Balanites aegyptiaca* was seven times more aggregated in disturbed sites compared to more regularly spaced trees in non-disturbed sites (T = 39.3 and T = 30.001). The poor *B. aegyptiaca* population status of the disturbed site shows that the conservation of this vulnerable species is essential for a sustainable management and utilization scheme.

Keywords: Balanitaceae; conservation; forests; rangelands; species dynamics; sustainable management



Citation: Mohammed, E.M.I.; H., E.A.M.; Ndakidemi, P.A.; Treydte, A.C. Anthropogenic Pressure on Tree Species Diversity, Composition, and Growth of *Balanites aegyptiaca* in Dinder Biosphere Reserve, Sudan. *Plants* 2021, 10, 483. https://doi.org/10.3390/plants10030483

Academic Editors: Lerma SJ Maldia and Byung Bae Park

Received: 9 February 2021 Accepted: 20 February 2021 Published: 4 March 2021

Publisher's Note: MDPI stays neutral with regard to jurisdictional claims in published maps and institutional affiliations.



Copyright: © 2021 by the authors. Licensee MDPI, Basel, Switzerland. This article is an open access article distributed under the terms and conditions of the Creative Commons Attribution (CC BY) license (https://creativecommons.org/licenses/by/4.0/).

1. Introduction

Natural forests, forest plantations, biosphere reserves, and other protected areas have always consolidated human lives ecologically and economically [1–3]. The ecological support of the forests can be observed through its hydrological functions, carbon sequestration, sites of recreation, biodiversity protection and conservation [1,4–6]. Their economic contribution includes the provision of food, timber and non-timber products, fodder for livestock, medicinal extracts, and shelter for humans and animals [2,7,8]. Biosphere reserves constitute a massive stock of biodiversity and perform a principal role towards the satisfaction of various needs for the local communities worldwide [9,10]. Particularly in sub-Saharan countries and the Sahel region, the recent and rapidly increasing over-exploitation and other human disturbances may strongly degrade the dynamics of these resources [11,12].

In eastern Africa, trees and shrubs, often growing inside or neighboring protected areas, provide multiple products and services to local people [13,14]. This high anthropogenic pressure can disturb the population dynamics of trees by eliminating their natural

Plants 2021, 10, 483 2 of 18

regeneration and the removal of mature trees [11,15,16]. Various tree species in the Dinder Biosphere Reserve (DBR), the oldest protected area in Sudan which borders three states (Gedaref, Sinnar, and the Blue Nile), are facing continuous disturbances from local communities through overgrazing and browsing by livestock, illegal harvesting, the debarking of tree stems and removal of branches [17,18].

While browsing likely affects the seedlings and saplings of highly palatable tree species [19–21], the human impact focuses on mature tree resources such as stem bark for medicine [22,23], stem and branches for timber [24,25] or firewood production [26–29]. Despite an ongoing high human and livestock pressure, information regarding the health status of the common tree species in the Dinder Biosphere Reserve is limited. Data about natural regeneration, the ratio of seedlings to saplings and mature trees, as well as the tree crown conditions and basal area contribution for these common trees are scarce.

Among the most frequently used tree species by local communities is *Balanites aegyptiaca* (L.) Del. This native and multipurpose tree species in Sudan is used for food, feed and medicine [30,31]. Its leaves are edible and its fruits are a source of income for local people around the protected areas and forest reserves [32–34]. Extracts from the roots, leaves, bark, and wood of the species have been used as an antioxidant, antifungal, and anticancer products [35–38]. The fruits of *B. aegyptiaca* are characterized by a high content of oil suitable for biodiesel production [39]. Despite these uses, little is known about this species' population in protected and unprotected areas, and the possible effect of illegal harvesting and livestock grazing on the population structure of *B. aegyptiaca* stands. Therefore, the current study aims to analyze the influence of anthropogenic pressure, in particular illegal harvesting and livestock browsing, on the tree species diversity, composition, and growth of *B. aegyptiaca* in the Dinder Biosphere Reserve, Sudan.

Livestock grazing and browsing affect the natural regeneration of trees and reduce the species diversity in frequently grazed/browsed areas [19,40,41]. Results on diversity responses to disturbance are indefinite; diversity indices are often lower in disturbed systems, as only limited tree species survive intensive browsing and illegal felling [24,42]. On the other hand, diversity might be higher, as plant communities can be enriched by pioneer species using the newly opened up space [1,43]. Further, the population structure and dynamics of trees as reflected by size, basal area, and stage of development can show the stage of recovery/resilience of the system [26]. We hypothesized that disturbed sites in the DBR had lower tree species diversity than the non-disturbed sites, and that only a few tree species will dominate. We investigated in particular whether species with a high importance value index (IVI), an index that quantifies the ecological significance of a species in a specific community [43,44], will be negatively affected by human and livestock disturbance. We further hypothesized that natural regeneration and growth will be severely reduced in the disturbed sites, while larger crown width and higher tree densities will be expected for *B. aegyptiaca* in the non-disturbed site.

2. Results

2.1. Low Tree Species Diversity and Density in Disturbed Sites

The non-disturbed site had a tree species richness that was more than twice as high as that in the disturbed site (p < 0.001, T = 19). The diversity index was also more than double that of the disturbed site, with a similar trend for Simpson's evenness index (p < 0.001, T = 32.6; and p < 0.05, T = 28.0, respectively).

The density of the seven most common mature trees ($F_{6,406} = 20.3$, p = 0.001), saplings ($F_{6,406} = 19.1$, p = 0.011), and seedlings ($F_{6,406} = 17.3$, p = 0.021) was significantly different between the non-disturbed and disturbed sites, with generally higher densities in the non-disturbed sites (Figure 1). This significant difference was mainly visible for *Combretum hartmannianum* Schweinf, *B. aegyptiaca*, *Anogeissus leiocarpus* (DC.) Guill and Perr., and *Lannea fruticosa* (Hochst.) Engl tree species, while *Acacia seyal* Del., showed a contrasting pattern, having higher densities in disturbed sites (Figure 1). The seedling density for both

Plants 2021, 10, 483 3 of 18

C. hartmannianum and *B. aegyptiaca* in the non-disturbed site was almost double that of the disturbed site (Figure 1).

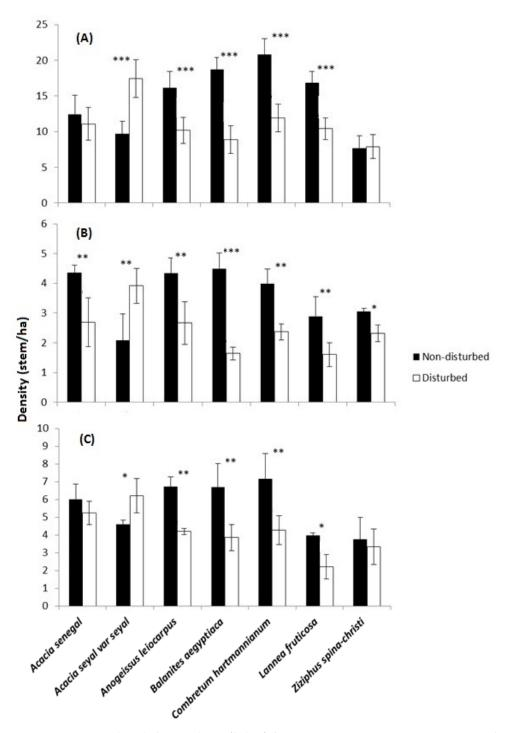


Figure 1. Average (\pm SE) density (stem/ha) of the seven most common tree species in the non-disturbed and disturbed sites of the Dinder Biosphere Reserve in the year of 2020. (**A**) Mature trees; (**B**) saplings; (**C**) seedlings. Asterisks above the bars show significant differences across the sites for each species according to Tukey's Post-Hoc tests (* = p < 0.05; ** = p < 0.01; *** = p < 0.001; n = 408).

Moreover, our findings showed that the proportion of the seven most common tree species were significantly different for adult trees ($F_{6,404} = 22.3$; p = 0.012), saplings ($F_{6,404} = 31.1$; p = 0.01), and seedlings ($F_{6,404} = 27.6$; p = 0.013) between the non-disturbed and disturbed sites, with high percentages of seedlings and saplings in the non-disturbed site

Plants 2021, 10, 483 4 of 18

and adult trees dominating the disturbed site (Figure 2). The percentage of the adult trees for *B. aegyptiaca*, *C. hartmannianum*, *L. fruticosa*, and *Ziziphus spina-christi* (L.) Desf., in the disturbed site were double that in non-disturbed site, while their seedlings were more than three times as high as those in the disturbed site (Figure 2). However, *Anogeissus leiocarpus* illustrated an inverse pattern, with higher proportions of seedlings and saplings in the disturbed sites and more adult trees in the non-disturbed sites.

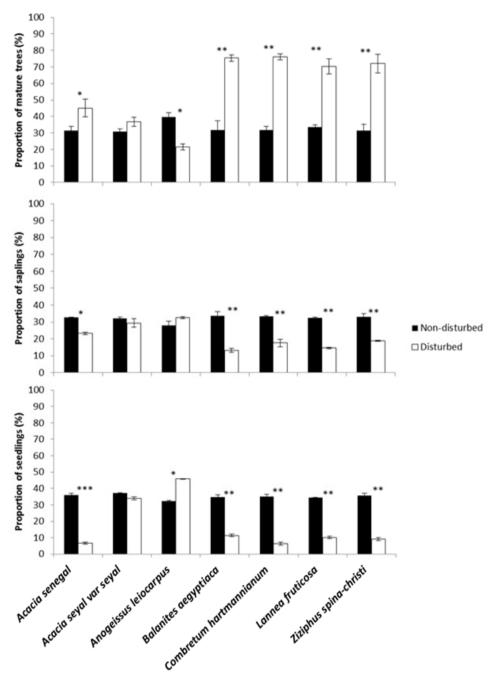


Figure 2. The proportions of mature trees, saplings and seedlings (%) of the seven most common tree species in the non-disturbed and disturbed sites of the Dinder Biosphere Reserve in the year of 2020. Asterisks above the bars show significant differences across the sites for each species according to Tukey's Post-Hoc tests (* = p < 0.05; *** = p < 0.01; *** = p < 0.001; n = 406).

2.2. High Importance Value Index (IVI) and High Dominance in Disturbed Sites

Both the disturbed and non-disturbed sites were dominated by *B. aegyptiaca*, *C. hart-mannianum* and *Acacia seyal var seyal*, all of which had a species importance value index

Plants 2021, 10, 483 5 of 18

(IVI) of >28 (Tables A1 and A2). Balanites aegyptiaca was the most dominant tree species in the non-disturbed site, but less so in the disturbed site ($F_{1,43} = 138.8$, p < 0.001). The importance value index (IVI) for the frequently encountered tree species was significantly higher in the disturbed vs. non-disturbed sites ($F_{6,406} = 88.3$, p = 0.0123).

We also found that relative abundance, dominance, and frequency for most tree species in the DBR were lower in the disturbed sites, except for *Acacia seyal* and *Acacia senegal* (L.) Willd., demonstrating the inverse trend ($F_{1,43} = 205.4$, p < 0.001). *Acacia seyal* was four times as dominant in the disturbed than in the non-disturbed site, while its abundance was almost double that of the non-disturbed site ($F_{1,43} = 164.3$, p < 0.01). The same trend was observed for the importance value index (Tables A1–A3). Further, the total number of mature trees for *B. aegyptiaca*, *Anogeissus leiocarpus* and *Lannea fruticosa* in the non-disturbed site was almost double and three times that of the disturbed site, respectively (Table A3).

Our principal component analysis on the IVI values showed that both the highest and lowest IVI values were found in disturbed sites. The first group (tree species with high IVI) was dominated by *Acacia seyal*, *Combretum hartmannianum*, *Balanites aegyptiaca*, *Ziziphus spina-christi*, and *Acacia senegal*), while the second and third groups (medium and low IVI values, respectively) were discriminated by *Anogeissus leiocarpus*, *Acacia polyacantha*, *Terminalia brownii* Fresen, *Lannea fruticosa*, *Dichrostachys cinerea* (L.) Wight and Arn., *Tamarindus indica* L., and *Sterculia setigera* Del (Figure 3). In addition, the analysis effectively expressed and explained 78% of the variation among the disturbed and non-disturbed sites.

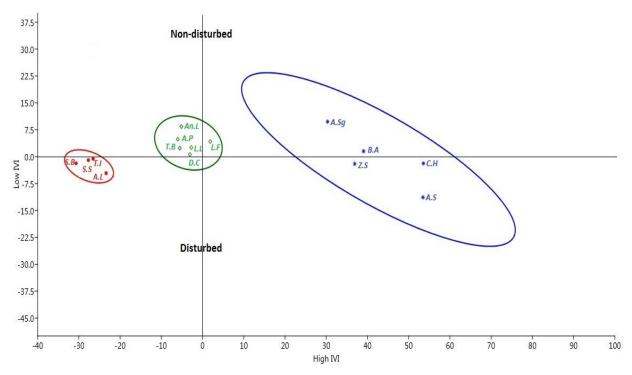


Figure 3. The projection of clustered groups of the common tree species at the disturbed and non-disturbed sites in the Dinder Biosphere Reserve, Sudan which was performed in the principal component analysis (PCA) based on the importance value index (IVI) values. Blue colored species are those with highest IVI, i.e., A.S = Acacia seyal var seyal, C.H = Combretum hartmannianum, Z.S = Ziziphus spina-christi, B.A = Balanites aegyptiaca, A.Sg = Acacia senegal. Green colored have intermediate IVI, i.e., An.L = Anogeissus leiocarpus, A.P = Acacia polyacantha Will, L.F = Lannea fruticosa, D.C = Dichrostachys cinerea, T.B = Terminalia brownii, while the red colored group has a low IVI, i.e., T.I = Tamarindus indica, S.B = Sclerocarya birrea (A. Rich) Hochst, A.L = Acacia seyal (Del.) var fistula (Schweinf) Oliv, and S.S = Sterculia setigera.

Plants 2021, 10, 483 6 of 18

2.3. Natural Regeneration and Growth form Distribution Are Highly Limited in Disturbed Sites

We found a vigorous natural regeneration at the non-disturbed site, where saplings and seedlings together represented more than 72% of the site population, while the disturbed site was dominated by mature trees with less than 15% saplings and seedlings (Figure 4). The growth form distributions (mature tree, sapling, and seedling) were significantly different within and between the disturbed and non-disturbed sites, with an inverse distribution pattern ($F_{2,48} = 116.4$, p = 0.034 and $F_{2,48} = 163.2$, p = 0.021, respectively; Figure 4).

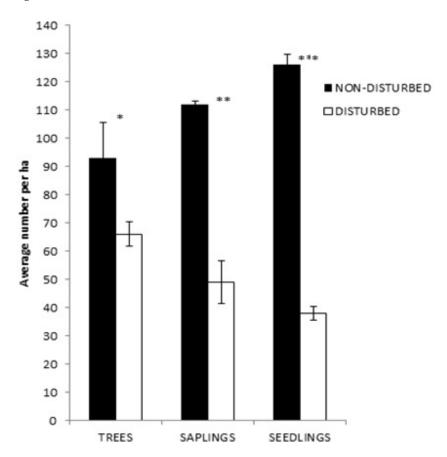


Figure 4. Average \pm SE number of stems of mature trees, saplings, and seedlings per ha across all tree species plotted along the disturbed and non-disturbed sites. Asterisks above bars signpost significant differences within the growth stages across the disturbed and non-disturbed sites according to Tukey's Post-Hoc tests (* = p < 0.05; ** = p < 0.01; *** = p < 0.001).

2.4. High Density and Crown Width of Balanites aegyptiaca in the Non-Disturbed Site

The density of *B. aegyptiaca* in the disturbed site was less than half that of the non-disturbed site (Table 1) while its tree crowns were twice as wide in the non-disturbed than in the disturbed sites. The basal area contribution (%) for *B. aegyptiaca* was significantly more aggregated in the disturbed site and more regularly spaced in the non-disturbed site (Blackman index, Table 1).

Plants 2021, 10, 483 7 of 18

Table 1. Mean (\pm SE) of the dendrometric parameters and Blackman index of *Balanites aegyptiaca* trees in the non-disturbed and disturbed sites at the Dinder Biosphere Reserve collected over one year. DBH = diameter at breast height (measured at 1.3 m above ground level). SE = standard error, T = paired sample t test, p = probability value.

Parameter	Non-Disturbed Site	Disturbed Site	T	р	
rarameter	Mean (±SE)	Mean (±SE)	1	Ρ	
Tree DBH (cm)	32.8 ± 0.7	27.5 ± 0.4	2.1	0.038	
Tree height (m)	12.5 ± 0.2	9.6 ± 0.1	3.6	0.001	
Tree crown width (m)	7.7 ± 0.2	3.3 ± 0.1	3.2	0.002	
Tree basal area (m^2 ha ⁻¹)	0.07 ± 0.03	0.06 ± 0.02	2.1	0.034	
Tree volume (m ³)	0.39 ± 0.02	0.27 ± 0.10	2.9	0.004	
Tree density (stem ha^{-1})	18.7 ± 0.4	8.9 ± 1.2	2.6	0.018	
Basal area contribution (%)	9.5 ± 0.3	23.1 ± 1.3	30.8	< 0.001	
Blackman index	0.52 ± 0.30	4.02 ± 0.40	39.3	< 0.001	

The diameter at breast height (DBH) of *B. aegyptiaca* in the non-disturbed site exhibited a bell-shaped normal distribution while it resembled an inverse J-shape, positive asymmetrical Weibull distribution in the disturbed site (W = 0.853; Figure 5). The distribution of height classes displayed a different trend, with juvenile trees dominating in the non-disturbed site and mature trees in the disturbed one (W = 0.845; Figure 6). Further, the correlation between crown width and DBH showed a strong positive relationship with $R^2 = 0.6$ for both the disturbed and non-disturbed sites (Figure 7). At the disturbed sites, the slope of crown width vs. DBH was lower, indicating that the site was dominated by the medium-sized trees.

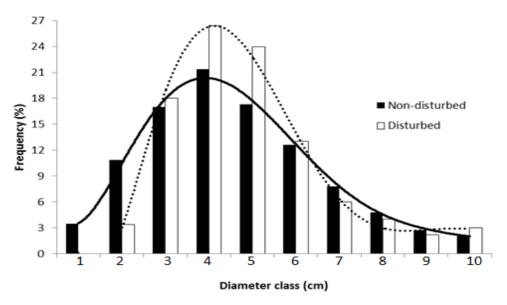


Figure 5. Weibull distribution for the tree diameter at breast height (DBH) of *B. aegyptiaca* in the non-disturbed and disturbed sites at the Dinder Biosphere Reserve, Sudan, along increasing DBH categories. Classes: 1 = 6-10 cm, 2 = 11-15 cm, 3 = 16-20 cm, 4 = 21-25 cm, 5 = 26-30 cm, 6 = 31-35 cm, 7 = 36-40 cm, 8 = 41-45 cm, 9 = 46-50 cm, 10 = 51-55 cm, and 10 = 545.

Plants 2021, 10, 483 8 of 18

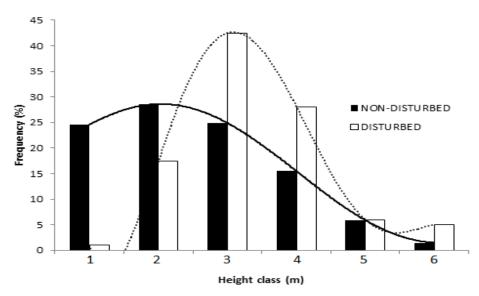


Figure 6. Weibull distribution for the tree height of *B. aegyptiaca* in the non-disturbed and disturbed sites at the Dinder Biosphere Reserve, Sudan, along increasing height categories. Classes: 1 = 3-5 m, 2 = 6-8 m, 3 = 9-11 m, 4 = 12-14 m, 5 = 15-17 m, 6 = 18-20 m, and n = 545.

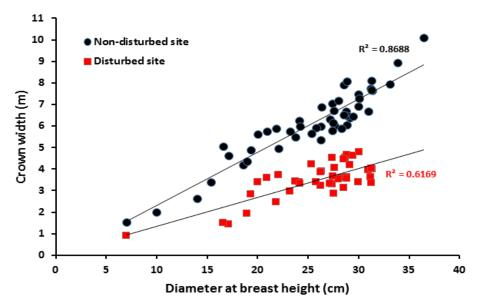


Figure 7. Correlation between crown width and diameter at breast height for *B. aegyptiaca* in the disturbed and non-disturbed sites at the Dinder Biosphere Reserve, n = 545.

3. Discussion

3.1. Low Tree Species Diversity and Density in Disturbed Sites

Our findings revealed that the disturbed site has lower species richness, diversity, and evenness compared to the non-disturbed site, which is consistent with [1,12]. Only a few tree species dominated the disturbed sites, which might be more tolerant to livestock browsing. However, as tree diversity is an essential component for a healthy forest system [45,46], this limited number of dominant tree species raises a critical concern. Researchers [47] concluded that 76% of perennial plants in southern Jeddah, Saudi Arabia, disappeared due to ecological and anthropogenic disturbances, while [48] reported that tree species diversity and richness of Slovenian forests were reduced from 272 to 243 species because of deer browsing and livestock grazing. In contrast, [49] documented that low and intermediate disturbances increased the tree species richness, diversity, and functional richness of the boreal forests in Ontario. Our low species richness and diversity in the disturbed site may be attributed to the intensive livestock browsing and illegal harvesting in the area.

Plants 2021, 10, 483 9 of 18

Accordingly, controlling livestock grazing and human trespassing in the Dinder Biosphere Reserve is crucial for minimizing this pressure and paving the way for tree recovery. We recommend that the introduction of community forestry in the degraded areas around the villages can contribute efficiently to controlling harvesting activities in reserves. However, we claim that awareness-raising programs are also urgently needed to reduce the current and future damage to natural regeneration in the reserve.

The inverse pattern of *Anogeissus leiocarpus* showing more seedlings and saplings in the disturbed sites and more adults in the non-disturbed site might be due to the intensive illegal harvesting of adult trees by the local community, as this species seems in high demand across eastern Africa [50–53]. Further, the high tannin content in its seedlings and saplings may reduce its palatability for livestock, and, hence, might have minimized the browsing impact [54].

3.2. High Importance Value Index (IVI) and Dominance in Disturbed Sites

Our results elucidate that *Acacia leata, A. mellifera* (Vahl) Benth, *A. polyacantha, A. senegal,* and *A. seyal var fistula* were frequent at the disturbed site. These tree species are characterized by a high growth rate and the ability to quickly encroach degraded and open spaced rangeland [55,56]. Hence, our disturbed areas might already show signs of bush encroachment through these species due to the intensive anthropogenic use. Accordingly, high densities of these *Acacia* species, combined with the ongoing illegal felling and livestock browsing, may compromise the recruitment of *B. aegyptiaca* seedlings and saplings in the disturbed site and eliminate its population, as was found for fruit and nut tree species [26,57,58]. The overutilization by livestock, bush encroachment, and overharvesting have also led to the degradation of useful tree species and a biodiversity decline in Ethiopia, Tanzania, and Botswana, respectively [56–58]. Our high value of IVI for *Acacia seyal* trees in disturbed sites, with a huge gap to the nearest tree species, is an indicator of the unbalanced ecosystem and needs urgent action to protect the vulnerable tree species in the area.

An unbalanced ecosystem generally appears as a result of biotic and abiotic disturbances or both, within or across different species [29,47,59]. For the disturbed sites in the DBR, both types were observed; the aggregated distribution patterns of *B. aegyptiaca* illustrated that seedlings and saplings were located in patches. In addition, the across-species trend was shown by the low tree species richness in the disturbed compared to the non-disturbed sites.

Furthermore, the tree stand density is linearly proportional to the basal area, a key parameter of relative occurrence (relative dominance) [60]. Our results highlight that tree species such as *B. aegyptiaca*, *T. brownii*, and *T. indica* have been over-utilized and their populations severely disturbed. These results are in line with [34] and [60,61], who concluded that illegal harvesting and livestock browsing affected the stand density and the IVI in the natural forests in Sudan.

3.3. Natural Regeneration and Growth form Distribution Limited in Disturbed Sites

We found that more than 85% of the tree species in the disturbed site have a poor regeneration status, and some species such as *T. indica* were only found in their mature stage. In contrast, seedlings and saplings of *B. aegyptiaca*, *Combretum hartmannianum*, *A. seyal*, *Anogeissus leiocarpus*, and *Lannea fruticosa* represented 72% of the tree population at the non-disturbed site. With the assumption that all tree species in DBR are native [14,62], disturbances resulting from environmental factors should affect them equally. Wild animals are present in the non-disturbed site and the buffer zone of the DBR [17,63,64], where we did not find any reduced tree recruitment. Therefore, the reduction in natural regeneration and crown width we found in our disturbed site likely results from intensive browsing by livestock and a reduction of seed production as branches are cut and edible fruits are collected by the local communities. Our findings are in line with previous studies in Kenya

Plants 2021, 10, 483 10 of 18

and Sudan [2,60,61], where felling mainly affected mature trees while new recruitment was hampered by over-browsing by livestock.

Intensive browsing by livestock influences the recruitment of the tree seedlings and saplings and disturbs the population dynamics [2,19,65]. The density of seedlings of Quercus ithaburensis Decne and Quercus agrifolia Ne'e in Israel and north California, respectively, declined to <50% of the initial population due to intensive browsing and overgrazing of livestock [66,67] and a 50% tree species decline was observed in the Galician oak forest of Northwest Spain [68]. In our study, the low percentage of seedlings and saplings in the disturbed sites (15%) indicates that the recruitment of seedlings and saplings to adult trees was severely interrupted. Likewise, illegal harvesting through the cutting of branches, debarking of the stem, and the removal of entire trees eliminate the vulnerable tree species and reduce the species diversity in the highly disturbed stands [1,12,60], which we could also see for *B. aegyptiaca* tree species. Therefore, we highlight that all areas with new regeneration of B. aegyptiaca and other vulnerable tree species in the transition zone of the DBR must be strongly protected to allow natural recovery. In our study, we did not include the effect of forest fire and drought, which might also reduce the success of natural regeneration and damage tree seedlings and saplings [20,69,70] as there was only limited information on these factors. However, we can show that already, human and livestock activities alone leave a significant negative effect on recruitment and persistence of most tree species in the DBR, highlighting the fragility of this ecosystem.

3.4. High Density and Crown Width of Balanites aegyptiaca in the Non-Disturbed Sites

We found the high density and crown width but the low basal area contribution of *B. aegyptiaca* in the non-disturbed sites. This situation might result from seasonal foraging patterns as, during the dry season, pastoralists and livestock keepers debranch mature and taller trees for livestock to browse [1,71,72]. During the wet season, livestock utilize and depend on perennial and herbaceous plants that are generally available in and around the villages [41,47,73]. A healthy population structure is usually characterized by higher seedling and sapling (young generation) proportions compared to mature trees [2,19,60]. Our results of higher seedling and sapling densities in the non-disturbed sites agree with these conclusions. Moreover, the lower slope of the correlation between the crown width and DBH of *B. aegyptiaca* in the disturbed site demonstrates that even healthy trees might be under high competition in disturbed sites and cannot fully expand for effective photosynthesis.

The variation in class frequency distribution across disturbance sites may result from the massive medicinal uses of *B. aegyptiaca* by local people as they prune the foliage, debark the stem and dig for tree roots [31,34,74]. Intensive pruning and bark removal will reduce the quantity of foliage and interrupts tree growth [1]. Although minor disturbance can enhance the biological diversity in natural forests [75], extensive use may accelerate forest degradation [71,76]. While our study is only a snapshot in time, i.e., covering only one year of assessment, it provides information that can be used to initiate comprehensive monitoring and awareness-raising programs about the current degraded situation and help managing the reserve on a sustainable basis, particularly *B. aegyptiaca* stands.

Other factors that might cause a fluctuation in natural regeneration are the type of browsers that dominate the site [21,77]. Goats are characterized by an extensive browsing habit with the preference for woody plants and broadleaved tree species [77–79], while cattle and camels prefer grazing on herbaceous plants and browsing the crown of mature trees, respectively [19,21,80]. Although grasses might protect small tree seedlings from browsing livestock [81,82], in the DBR, only little grass cover remained during the dry season, and grasses were severely overgrazed by livestock [14,73,83]. Researchers [78] have documented that more than 85% of *Pinus sylvestris* L saplings in Mediterranean mountains were browsed more than once per season by goats, and more than 30% of the apical shoot had been consumed after establishment. Such browsing activity can eliminate the species

Plants 2021, 10, 483 11 of 18

in its critical stage of development and hinder the tree population dynamic, particularly for vulnerable species such as *B. aegyptiaca*.

4. Materials and Methods

4.1. Study Area

The study was conducted in the Dinder Biosphere Reserve (DBR), Sudan, located at 12°26′ N, 12°42′ N, 34°48′ E and 35°02′ E (Figure 8), with a total area of 10,291 km² [73]. The average monthly minimum and maximum temperatures were 18 °C and 30 °C, respectively, while the average annual rainfall was 775 mm [64,84]. The DBR consists of three zones, which are the transition, buffer, and core zone [17,18] (Figure 8). The transition zone is under high human pressure, encompassing more than 20 villages (disturbed), while the core zone is fully protected (non-disturbed) [73]. The disturbed site is under high anthropogenic pressure by frequent illegal harvesting, livestock grazing and agriculture [18,73] while at the non-disturbed site, timber harvesting, pastoral and agricultural as well as charcoal production are prohibited [14,73].

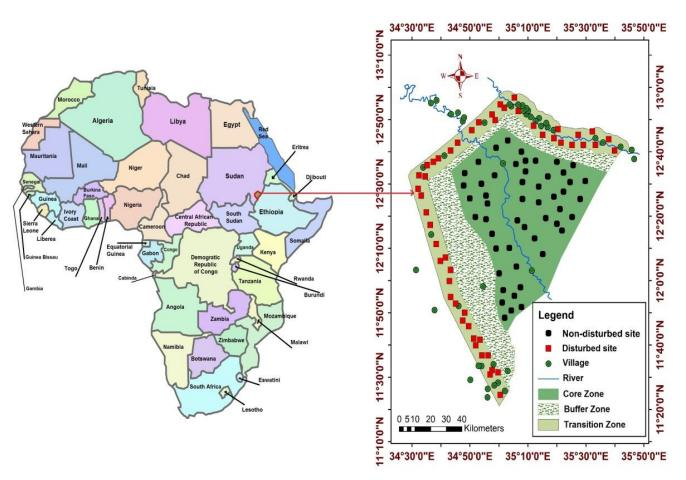


Figure 8. Map of the Dinder Biosphere Reserve, Sudan, including the sampling locations at the disturbed and non-disturbed sites during our assessment of tree species composition and growth characteristics of *B. aegyptiaca* over one year from April 2019 to April 2020.

4.2. Data Collection

We randomly laid out 100 rectangular sample plots of 25 m \times 40 m (1000 m²) across the study area, 50 each in the disturbed and non-disturbed site, respectively, from April 2019 to April 2020. Within each sample plot, we identified all tree species and grouped them into adult trees with a stem diameter at breast height (diameter at 1.3 m above the ground) of DBH > 7 cm [60], saplings (core diameter < 7 cm and >3 cm; [10]) and seedlings

Plants 2021, 10, 483 12 of 18

(core diameter < 3 cm) and a height of H < 1 m [85,86]. For all adult trees, we measured the DBH, total tree height (H), crown width (CW) and crown height (CH). Calipers (65 cm) were used for measuring the diameter at breast height (DBH) for the small trees and diameter tapes (5 m) for the larger ones. We used a Suunto clinometer for measuring H and a Spiegel Relaskope for the measurements of CH as recommended by [86–88]. The CW was measured by using a tape measure (50 m) in eight directions from the main tree stem (every 45 degree) to the vertically projected edge of the crown [88]. All assessed tree species in this study were identified by a botanist and the literature [28,89].

4.3. Data Analysis

For each sample plot, we calculated the means of the tree size parameters (diameter at breast height, height, and crown width) as recommended by [1,12]. We also computed tree basal area (m²), tree density (number of trees ha⁻¹), and importance value index (IVI) [1,12,60,61], (Table 2). This index results from the integration of relative frequency, relative abundance, and relative dominance, which are all expressed in percentages [1]. The values of IVI vary from 0 to 300, with 0 indicating no importance while values close to 300 show high importance of the species within the tree species community [12,90].

Table 2. Utilized equations for the calculation of dendrometric and structural parameters of the tree species collected in the Dinder Biosphere Reserve, Sudan, over a period of one year in sites of different anthropogenic pressure. DBH_i is the diameter at breast height of the ith tree (cm), n represents the total number of trees in the sample, and s is the area sampled. σ_N^2 and μ_N represent the variance and mean, respectively, of the s aegyptiaca tree density of the site. Density is the number of stems per sampled area. s is the basal area of s aegyptiaca trees while s is the basal area for all tree species encountered per site (stand basal area).

Parameter	Equation	Reference
Tree basal area (g)	$g = (\pi \div 4) \times DBH_i^2$	[61]
Stand basal area (G)	$G = (n \div 4 s) \times \sum DBH_i^2$	[12]
Stand density (N)	$N = n \div \overline{s}$	[1]
Species abundance (A)	A = Total number of trees for a species \div Area sampled	[61]
Relative abundance (RA)	RA = (Abundance of a species \div Total abundance for all) \times 100	[12]
Species dominance (D)	D = Total basal area of a species \div area sampled	[61]
Relative dominance (RD)	RD = (Coverage of a species \div Total coverage for all) \times 100	[12]
Species frequency (F)	F = Occurrence or absence of species in a sample plot	[60]
Relative frequency (RF)	RF = (Frequency of a species \div Total frequency for all) \times 100	[61]
Importance Value Index	IVI = RA + RD + RF	[12]
Blackman Index (IB)	$IB = \sigma_N^2 \div \mu_N$	[1]
Basal area contribution	$Cs = (G_B \div G) \times 100$	[1]

The species richness (S) was calculated as the number of species recorded in each site [1]. Moreover, to measure the stand diversity, Simpson's reciprocal Index of Diversity (I_D) and Simpson's evenness (Eq) were calculated by applying the following equations [1,12]:

Simpson's reciprocal Index
$$(I_D) = \frac{1}{\sum_{i=1}^{sp} \frac{n_i(n_i-1)}{n(n-1)}}$$
, (1)

Simpson's evenness
$$(Eq) = \frac{I_D}{I_{max}}$$
 with $I_{max} = S$, (2)

Plants 2021, 10, 483 13 of 18

 n_i is the number of trees of species i, n is the overall number of trees cruised in the plot, and sp is the number of species found in the considered plot. I_{max} represents the maximum value of the Simpson's diversity index and S is the species richness.

The mean and coefficient of variation for all calculated parameters were computed for all sample plots and species by using Minitab 17. One-way ANOVA in JAMOVI (version 1.1.7) was performed to compare mean numbers of trees, saplings, and seedlings in the non-disturbed and disturbed sites. A paired sampled *T*-test was accomplished using JAMOVI to compare the studied dendrometric parameters between the sites. The same tests also applied for the comparison between diversity indices in the two studied sites as recommended by [1,12]. Further, we ran a hierarchical cluster analysis (HCA) in Past (version 3.6) to group the values of IVI, and the three resulted groups for both the disturbed and non-disturbed sites were projected in the principal component analysis (PCA).

Weibull distribution was used to distinguish between size class distributions of *B. ae-gyptiaca* in the disturbed and non-disturbed sites [1,12] in Minitab 17.

5. Conclusions

Our study findings elucidated that the disturbed sites in the Dinder Biosphere Reserve have low species richness, diversity and natural regeneration compared to the non-disturbed sites. Moreover, vulnerable species such as *B. aegyptiaca* are severely impacted by anthropogenic disturbances, and their natural regeneration might be at risk. The results also revealed that *A. seyal* was the most dominant tree species in the disturbed site, which may show its bush encroachment properties [55,56]. We also demonstrated that more than 85% of the tree species in the disturbed sites have poor natural regeneration, which may mainly result from the intensive livestock grazing and browsing. We showed that species such as *Tamarindus indica*, *Adansonia digitata*, *Terminalia brownii*, and *Piliostigma reticulatum* have the lowest importance value index, and even, some of them are found only in the mature stage. Such species need urgent protection and conservation measures to recover and restore naturally before they collapse and disappear.

Furthermore, we found a low tree diversity and natural regeneration, particularly in areas that were exposed to intensive goats browsing (see also Mohammed et al. 2021, in review). Goats generally browse a diversified range of tree species at different heights from close to ground level up to the height of 2.10 m [21], which makes goats the most harmful livestock to natural regeneration.

We claim that the current policy of managing the transition zone (disturbed site) of the Dinder Biosphere Reserve must be revised, and more restrictions should be endorsed to eliminate this intensive illegal harvesting. We further recommended a comprehensive monitoring program in the transition zone (disturbed site) to control the browsing of livestock within the reserve and promote the natural regeneration of *B. aegyptiaca* and other vulnerable tree species.

Author Contributions: Conceptualization, E.M.I.M. and A.C.T.; methodology, E.M.I.M., P.A.N. and A.C.T.; software, E.M.I.M. and E.A.M.H.; validation, E.M.I.M. and A.C.T.; formal analysis, E.M.I.M. and A.C.T.; investigation, E.M.I.M. and E.A.M.H.; resources, E.M.I.M.; data curation, E.M.I.M., E.A.M.H., P.A.N. and A.C.T.; writing—original draft preparation, E.M.I.M.; writing—review and editing, E.A.M.H., P.A.N. and A.C.T.; visualization, E.M.I.M.; supervision, E.A.M.H., P.A.N. and A.C.T.; funding acquisition, E.M.I.M. All authors have read and agreed to the published version of the manuscript.

Funding: This research received no external funding.

Acknowledgments: The authors would like to thank the University of Gezira (UG) for the research facilities and logistic support during the fieldwork period, the Regional Universities Forum for Capacity Building in Agriculture (RUFORUM) for the GTA scholarship, and Wildlife Conservation General Administration (WCGA) for the research permit.

Plants 2021, 10, 483 14 of 18

Conflicts of Interest: The authors declare no conflict of interest.

Appendix A

Table A1. Total number, relative abundance, dominance, frequency and IVI of the tree species counted and measured in the disturbed site in the Dinder Biosphere Reserve.

Species	N	Relative Abundance (%)	Relative Dominance (%)	Relative Frequency (%)	IVI
Acacia leata	26	1.0	0.5	3.4	4.9
Acacia mellifera	56	2.2	1.0	3.9	7.1
Acacia polyacantha	35	1.4	0.8	2.0	4.1
Acacia senegal	144	7.8	6.2	7.8	21.8
Acacia seyal var fistula	65	2.6	1.7	3.9	8.2
Acacia seyal var seyal	514	27.8	37.1	14.5	79.4
Adansonia digitata	10	0.4	1.1	2.0	3.4
Anogeissus leiocarpus	97	3.8	3.9	2.9	10.7
Balanites aegyptiaca	187	10.1	13.6	12.7	36.4
Combretum hartmannianum	226	12.2	4.4	11.5	38.1
Dichrostachys cinerea	41	1.6	0.7	3.4	5.8
Lannea fruticosa	52	2.1	0.9	2.4	5.4
Lonchocarpus laxiflorus	171	9.3	3.5	6.6	19.4
Sterculia setigera	40	1.6	1.7	2.0	5.2
Tamarindus indica	12	0.6	0.8	2.0	3.4
Terminalia brownii	25	1.0	0.7	1.5	3.2
Ziziphus spina-christi	142	7.7	6.4	10.8	24.9

 \overline{N} = Total number of trees per site; IVI = Importance value index for each tree species per site.

Table A2. Total number, relative abundance, dominance, frequency and IVI of the tree species counted and measured in the non-disturbed site in the Dinder Biosphere Reserve.

Species	N	Relative Abundance (%)	Relative Dominance (%)	Relative Frequency (%)	IVI	
Acacia polyacantha	54	2.2	0.8	2.0	5.0	
Acacia senegal	161	5.5	4.1	3.3	12.9	
Acacia seyal var fistula	27	1.1	0.4	1.1	2.6	
Acacia seyal var seyal	319	10.9	9.1	8.4	28.4	
Anogeissus leiocarpus	182	7.4	8.8	5.1	21.3	
Balanites aegyptiaca	358	16.7	17.8	13.5	48.0	
Boscia senegalensis	31	1.3	0.5	3.6	5.3	
Boswellia papyrifera	96	2.5	3.5	3.0	9.0	
Combretum aculeatum	30	1.2	0.5	3.6	5.2	
Combretum ghasalense	67	2.7	2.7	2.6	7.9	
Combretum glutinosum	87	3.5	3.5	4.0	11.0	
Combretum hartmannianum	321	11.0	14.8	6.4	36.2	
Commiphora africana	32	1.3	1.9	2.3	5.5	
Dalbergia melanoxylon	45	1.8	1.2	2.6	5.5	
Dichrostachys cinerea	31	1.3	0.5	4.0	5.8	
Diospyros mespiliformis	44	1.8	1.6	2.0	5.4	
Gardenia lutea	36	1.5	0.6	3.6	5.7	
Hyphaena thebiaca	49	2.0	2.9	2.6	7.4	
Lannea fruticosa	184	4.5	4.4	5.6	14.5	
Lannea nigritana	91	3.7	3.4	3.7	10.8	
Lannea schimperi	36	1.5	1.9	1.7	5.1	
Maerua angolensis	30	1.5	0.6	2.8	5.3	
Piliostigma reticulatum	20	0.8	0.6	1.1	2.6	
Pseudocedreca kotschyi	58	2.4	2.7	3.4	8.5	
Pterocarpus lucens	50	2.0	3.1	2.0	7.1	
Sclerocarya birrea	48	2.0	2.6	2.3	6.8	
Sterculia setigera	84	3.4	5.0	4.0	12.3	
Stereospermum kunthianum	16	0.7	0.9	1.1	2.6	
Strychnos innocua	28	1.1	0.7	3.6	5.4	
Tamarindus indica	19	0.8	1.0	0.9	2.6	

Plants 2021, 10, 483 15 of 18

Table A2. Cont.

Species N		Relative Abundance (%)	Relative Dominance (%)	Relative Frequency (%)	IVI	
Terminalia brownii	14	0.6	0.7	0.6	1.9	
Terminalia macroptera	52	2.1	3.1	2.3	7.5	
Xeromphis nilotica	29	1.5	0.4	3.7	5.6	
Ximenia americana	41	1.7	0.9	2.8	5.3	
Ziziphus spina-christi	154	5.3	3.0	5.1	13.4	

N = Total number of trees per site; IVI = Importance value index for each tree species per site.

Table A3. Total number, relative abundance, dominance, frequency and the Importance Value Index calculated for each species per site (IVI) for the seven most frequently encountered tree species in non-disturbed and disturbed sites at the Dinder Biosphere Reserve, Sudan, during the assessment in February–April 2020. Non = Non-disturbed site; Dis = Disturbed site. Calculations were carried out for mature trees, seedlings and saplings of each species combined.

Species	N		Relative Abundance (%)		Relative Dominance (%)		Relative Frequency (%)		IVI	
	Non	Dis	Non	Dis	Non	Dis	Non	Dis	Non	Dis
Acacia senegal	161	144	5.5	7.8	4.1	6.2	3.3	7.8	12.9	21.8
Acacia seyal var seyal	319	514	10.9	27.8	9.1	37.1	8.4	14.5	28.4	79.4
Anogeissus leiocarpus	182	97	7.4	3.8	8.8	3.9	5.1	2.9	21.3	10.7
Balanites aegyptiaca	358	187	16.7	10.1	17.8	13.6	13.5	12.7	48.0	36.4
Combretum hartmannianum	321	226	11.0	15.3	14.8	17.4	6.4	12.6	36.2	45.3
Lannea fruticosa	184	52	4.5	2.1	4.4	0.9	5.6	2.4	14.5	5.4
Ziziphus spina-christi	154	142	5.3	7.7	3.0	6.4	5.1	10.8	13.4	24.9

 \overline{N} = Total number of trees per site; \overline{IVI} = Importance value index for each tree species per site.

References

- 1. Assogbadjo, A.E.; Kakaï, R.L.G.; Sinsin, B.; Pelz, D. Structure of Anogeissus leiocarpa Guill., Perr. natural stands in relation to anthropogenic pressure within Wari-Maro Forest Reserve in Benin. *Afr. J. Ecol.* **2010**, *48*, 644–653.
- 2. Maua, J.O.; Tsingalia, H.M.; Cheboiwo, J.; Odee, D. Population structure and regeneration status of woody species in a remnant tropical forest: A case study of South Nandi forest, Kenya. *Glob. Ecol. Conserv.* **2020**, *21*, e00820. [CrossRef]
- 3. Singh, S.; Malik, Z.A.; Sharma, C.M. Tree species richness, diversity, and regeneration status in different oak (Quercus spp.) dominated forests of Garhwal Himalaya, India. *J. Asia Pac. Biodivers.* **2016**, *9*, 293–300. [CrossRef]
- 4. Treydte, A.C.; Heitkönig, I.M.A.; Prins, H.H.T.; Ludwig, F. Trees improve grass quality for herbivores in African savannas. *Perspect. Plant. Ecol. Evol. Syst.* **2007**, *8*, 197–205. [CrossRef]
- 5. Asigbaase, M.; Sjogersten, S.; Lomax, H.B.; Dawoe, E. Tree diversity and its ecological importance value in organic and conventional cocoa agroforests in Ghana. *PLoS ONE* **2019**, *14*, e0210557. [CrossRef]
- 6. Belsky, A.J. Influences of trees on savanna productivity: Tests of shade, nutrients, and tree-grass competition. *Ecology* **1994**, 75, 922–932. [CrossRef]
- 7. Mukul, S.A.; Rashid, A.Z.M.M.; Uddin, M.B.; Khan, N.A. Role of non-timber forest products in sustaining forest-based livelihoods and rural households' resilience capacity in and around protected area: A Bangladesh study. *J. Environ. Plan. Manag.* **2016**, *59*, 628–642. [CrossRef]
- 8. Powell, B.; Ickowitz, A.; McMullin, S.; Jamnadass, R.; Padoch, C.; Pinedo-Vasquez, M.; Sunderland, T. The role of forests, trees and wild biodiversity for nutrition-sensitive food systems and landscapes. In Proceedings of the Expert Background Paper for the International Conference on Nutrition, Rome, Italy, 19–21 November 2014; pp. 1–25.
- 9. Pfeifer, M.; Burgess, N.D.; Swetnam, R.D.; Platts, P.J.; Willcock, S.; Marchant, R. Protected areas: Mixed success in conserving East Africa's evergreen forests. *PLoS ONE* **2012**, *7*, e39337. [CrossRef]
- 10. Tripathi, O.P.; Tripathi, R.S. Community composition, structure and management of subtropical vegetation of forests in Meghalaya State, northeast India. *Int. J. Biodivers. Sci. Ecosyst. Serv. Manag.* **2010**, *6*, 157–163. [CrossRef]
- 11. Abdou, L.; Morou, B.; Abasse, T.; Mahamane, A. Analysis of the structure and diversity of Prosopis africana (G. et Perr.) Taub. Tree stands in the Southeastern Niger. *J. Plant Stud.* **2016**, *5*, 58. [CrossRef]
- 12. Idrissa, B.; Soumana, I.; Issiaka, Y.; Karimou, A.; Mahamane, A.; Mahamane, S.; Weber, J. Trend and Structure of Populations of Balanites aegyptiaca in Parkland Agroforestsin Western Niger. *Annu. Res. Rev. Biol.* **2018**, 22, 1–12. [CrossRef]
- 13. Taha, M.E.; Rizig, H.A.; Elamin, H.M.A.; Eltahir, M.E.S.; Bekele, T. Role of Non-Wood Forest Products in Welfare of Beneficiary Stakeholders in Sheikan Locality, North Kordofan State, Sudan. *Int. J. Agric. For. Fish.* **2015**, *3*, 129–136.

Plants 2021, 10, 483 16 of 18

14. Wassie, H.M. Potentials and Challenges of Alatish and Dinder National Parks (Ethiopia, Sudan)—Implementing Transboundary Park Cooperation. Master's Thesis, University of Klagenfurt, Klagenfurt, Austria, 2011.

- 15. Endale, Y.; Derero, A.; Argaw, M.; Muthuri, C. Farmland tree species diversity and spatial distribution pattern in semi-arid East Shewa, Ethiopia. *For. Trees Livelihoods* **2017**, *26*, 199–214. [CrossRef]
- 16. Sales-Baptista, E.; d'Abreu, M.C.; Ferraz-de-Oliveira, M.I. Overgrazing in the Montado? The need for monitoring grazing pressure at paddock scale. *Agrofor. Syst.* **2016**, *90*, 57–68. [CrossRef]
- 17. Yousif, R.A.; Mohammed, F.A. Trends of poaching, Livestock Trespassing, Fishing and Resource Collection from 1986–2010 in Dinder National Park, Sudan. *J. Life Sci. Biomed.* **2012**, *2*, 105–109.
- 18. Mohammed, A.N.E.; Hashim, I.M. Illegal and patrolling activities in Dinder National Park from 1959–2010. *J. Nat. Resour. Environ. Stud.* **2015**, 6456, 22–32.
- 19. Ball, L.; Tzanopoulos, J. Livestock browsing affects the species composition and structure of cloud forest in the Dhofar Mountains of Oman. *Appl. Veg. Sci.* **2020**, *23*, 363–376. [CrossRef]
- Kochare, T.; Tamir, B.; Kechero, Y. Palatability and animal preferences of plants in small and fragmented land holdings: The case of Wolayta Zone, Southern Ethiopia. Agric. Res. Technol. Open Access J. 2018, 14, 55–59. [CrossRef]
- 21. Sanon, H.O.; Kaboré-Zoungrana, C.; Ledin, I. Behaviour of goats, sheep and cattle and their selection of browse species on natural pasture in a Sahelian area. *Small Rumin. Res.* **2007**, *67*, 64–74. [CrossRef]
- 22. Ssegawa, P.; Kasenene, J.M. Medicinal plant diversity and uses in the Sango bay area, Southern Uganda. *J. Ethnopharmacol.* **2007**, 113, 521–540. [CrossRef]
- 23. Suleiman, M.S.; Wasonga, V.O.; Mbau, J.S.; Suleiman, A.; Elhadi, Y.A. Non-timber forest products and their contribution to households income around Falgore Game Reserve in Kano, Nigeria. *Ecol. Process.* **2017**, *6*, 1–14. [CrossRef]
- 24. Fox, T.R. Sustained productivity in intensively managed forest plantations. For. Ecol. Manag. 2000, 138, 187–202. [CrossRef]
- 25. Gustafsson, L.; Baker, S.C.; Bauhus, J.; Beese, W.J.; Brodie, A.; Kouki, J.; Lindenmayer, D.B.; Lhmus, A.; Pastur, G.M.; Messier, C.; et al. Retention forestry to maintain multifunctional forests: A world perspective. *Bioscience* **2012**, *62*, 633–645. [CrossRef]
- 26. Cantarello, E.; Lovegrove, A.; Orozumbekov, A.; Birch, J.; Brouwers, N.; Newton, A.C. Human impacts on forest biodiversity in protected Walnut-fruit forests in Kyrgyzstan. *J. Sustain. For.* **2014**, *33*, 454–481. [CrossRef]
- 27. Chaturvedi, R.K.; Raghubanshi, A.S.; Singh, J.S. Effect of grazing and harvesting on diversity, recruitment and carbon accumulation of juvenile trees in tropical dry forests. *For. Ecol. Manag.* **2012**, 284, 152–162. [CrossRef]
- 28. Seth, M.K. Trees and their economic importance. Bot. Rev. 2004, 69, 321–376. [CrossRef]
- 29. Sukhbaatar, G.; Baatarbileg, N.; Battulga, P.; Batsaikhan, G.; Khishigjargal, M.; Batchuluun, T.; Gradel, A. Which selective logging intensity is most suitable for the maintenance of soil properties and the promotion of natural regeneration in highly continental scots pine forests?—Results 19 years after harvest operations in Mongolia. *Forests* **2019**, *10*, 141. [CrossRef]
- 30. Elfeel, A.; Warrag, I.; Musnal, A. Response of Balanites aegyptiaca (L.) Del. Seedlings from Varied Geographical Source to Imposed Drought Stress. *Discov. Innov.* **2007**, *18*, 319–325.
- 31. Fadl, K.E.M. Balanites aegyptiaca (L.): A Multipurpose Fruit Tree in Savanna Zone of Western Sudan. *Int. J. Environ.* **2015**, *4*, 166–176. [CrossRef]
- 32. Abdelrahim, M. Contribution of Non-wood Forest Products in Support of Livelihoods of Rural People Living in the Area South of Blue Nile State, Sudan. *Int. J. Agric. For. Fish.* **2015**, *3*, 189–194.
- 33. Adam, Y.O.; Pretzsch, J.; Pettenella, D. Contribution of Non-Timber Forest Products livelihood strategies to rural development in drylands of Sudan: Potentials and failures. *Agric. Syst.* **2013**, *117*, 90–97. [CrossRef]
- 34. Younis, A.; Younis, I.; Mustafa, H.F.; Ballal, M.A. Perception of the Local Community Towards Utilization and Role of Non-wood Forest Products in Bahr Alarab Locality, East. *IOSR J. Agric. Vet. Sci.* **2018**, *11*, 74–81.
- 35. Tesfaye, A. Balanites (Balanites aegyptiaca) Del., Multipurpose Tree a Prospective Review. *Int. J. Mod. Chem. Appl. Sci.* **2015**, *3*, 189–194.
- 36. Hassanin, K.M.A.; Mahmoud, M.O.; Hassan, H.M.; Abdel-Razik, A.R.H.; Aziz, L.N.; Rateb, M.E. Balanites aegyptiaca ameliorates insulin secretion and decreases pancreatic apoptosis in diabetic rats: Role of SAPK/JNK pathway. *Biomed. Pharmacother.* **2018**, 102, 1084–1091. [CrossRef]
- 37. Abdel-Motaal, A.; El-Askary, H.; Crockett, S.; Kunert, O.; Sakr, B.; Shaker, S.; Grigore, A.; Albulescu, R.; Bauer, R. Aldose reductase inhibition of a saponin-rich fraction and new furostanol saponin derivatives from Balanites aegyptiaca. *Phytomedicine* **2015**, 22, 829–836. [CrossRef]
- 38. Abou-Khalil, N.S.; Abou-Elhamd, A.S.; Wasfy, S.I.A.; El Mileegy, I.M.H.; Hamed, M.Y.; Ageely, H.M. Antidiabetic and Antioxidant Impacts of Desert Date (Balanites aegyptiaca) and Parsley (Petroselinum sativum) Aqueous Extracts: Lessons from Experimental Rats. *J. Diabetes Res.* **2016**, 2016, 1–10. [CrossRef]
- 39. Chapagain, B.P.; Yehoshua, Y.; Wiesman, Z. Desert date (Balanites aegyptiaca) as an arid lands sustainable bioresource for biodiesel. *Bioresour. Technol.* **2009**, *100*, 1221–1226. [CrossRef]
- 40. Kikoti, I.; Mligo, C. Impacts of livestock grazing on plant species composition in montane forests on the northern slope of Mount Kilimanjaro, Tanzania. *Int. J. Biodivers. Sci. Ecosyst. Serv. Manag.* **2015**, *11*, 114–127. [CrossRef]
- 41. Luginbuhl, J.; Mueller, J.P.; Green, T.J.; Chamblee, S.D.; Glennon, M.H. Grazing and Browsing Behavior, Grazing Management, Forage Evaluation and Goat Performance: Strategies to Enhance Meat Goat Production in North Carolina. *Agric. Life Sci.* **2010**, *1*, 73–87.

Plants 2021, 10, 483 17 of 18

42. Müller, K.; Dickhoefer, U.; Lin, L.; Glindemann, T.; Wang, C.; Schönbach, P.; Wan, H.W.; Schiborra, A.; Tas, B.M.; Gierus, M.; et al. Impact of grazing intensity on herbage quality, feed intake and live weight gain of sheep grazing on the steppe of Inner Mongolia. *J. Agric. Sci.* 2014, 152, 153–165. [CrossRef]

- 43. Weldemariam, C.E.; Jakisa, S.E.; Ahebwe, A.D. Implication of forest zonation on tree species composition, diversity and structure in Mabira Forest, Uganda. *Environ. Earth Ecol.* **2017**, *1*, 112–122. [CrossRef]
- 44. Kacholi, D.S. Analysis of Structure and Diversity of the Kilengwe Forest in the Morogoro Region, Tanzania. *Int. J. Biodivers.* **2014**, 2014, 1–8. [CrossRef]
- 45. Bohn, F.J.; Huth, A. The importance of forest structure to biodiversity-productivity relationships. *R. Soc. Open Sci.* **2017**, *4*, 160521. [CrossRef]
- 46. Hofhansl, F.; Chacón-Madrigal, E.; Fuchslueger, L.; Jenking, D.; Morera-Beita, A.; Plutzar, C.; Silla, F.; Andersen, K.M.; Buchs, D.M.; Dullinger, S.; et al. Climatic and edaphic controls over tropical forest diversity and vegetation carbon storage. *Sci. Rep.* **2020**, *10*, 1–11. [CrossRef]
- 47. Fakhry, A.M.; Khazzan, M.M.; Aljedaani, G.S. Impact of disturbance on species diversity and composition of Cyperus conglomeratus plant community in southern Jeddah, Saudi. *J. King Saud Univ. Sci.* **2020**, 32, 600–605. [CrossRef]
- 48. Kutnar, L.; Nagel, T.A.; Kermavnar, J. Effects of disturbance on understory vegetation across slovenian forest ecosystems. *Forests* **2019**, *10*, 1048. [CrossRef]
- 49. Solar, R.R.d.C.; Barlow, J.; Andersen, A.N.; Schoereder, J.H.; Berenguer, E.; Ferreira, J.N.; Gardner, T.A. Biodiversity consequences of land-use change and forest disturbance in the Amazon: A multi-scale assessment using ant communities. *Biol. Conserv.* **2016**, 197, 98–107. [CrossRef]
- 50. Ogunwusi, A.A.; Onwualu, A.; Ogunsanwo, O. Comparative analysis of wood properties of Afzelia africana and Anogeissus leiocarpus Growing in Nigeria. *Chem. Mater. Res.* **2013**, *3*, 8–13.
- 51. Bello, A.A.; Jimoh, A.A. Some physical and mechanical properties of African birch (*Anogeissus leiocarpus*) timber. *J. Appl. Sci. Environ. Manag.* **2018**, 22, 79. [CrossRef]
- 52. Mukhtar, Y.; Abdu, K.; Maigar, A.K. Efficacy of Anogeissus leiocarpus (DC.) as potential therapeutic agent against Trypanosomiasis diseases: A review. *Int. J. Heal. Pharm. Res.* **2017**, *3*, 1–9.
- Mann, A.; Yusuf, A.; Daniyan, S. TLC analysis and bioactivity screening of the stem bark extract of Anogeissus leiocarpus against multi-resistant Staphylococcus aureus and quantification of its phytoconstituents. Res. J. Pharm. Biol. Chem. Sci. 2014, 5, 187–203.
- 54. Salih, E.Y.A.; Kanninen, M.; Sipi, M.; Luukkanen, O.; Hiltunen, R.; Vuorela, H.; Julkunen-Tiitto, R.; Fyhrquist, P. Tannins, flavonoids and stilbenes in extracts of African savanna woodland trees Terminalia brownii, Terminalia laxiflora and Anogeissus leiocarpus showing promising antibacterial potential. S. Afr. J. Bot. 2017, 108, 370–386. [CrossRef]
- 55. Eltayb, M.T.A.; Magid, T.D.A. Effect of Felling Period and Types on Acacia seyal (Del) Ability to Generate by Sprouts in Rawashda Forest, Gedarif State, Sudan. *J. For. Prod. Ind.* **2013**, *2*, 13–20.
- 56. Neelo, J.; Teketay, D.; Kashe, K.; Masamba, W. Stand structure, diversity and regeneration status of woody species in open and exclosed dry woodland sites around Molapo farming areas of the Okavango Delta, Northeastern Botswana. *Open J. For.* **2015**, *5*, 313–328. [CrossRef]
- 57. Kimaro, J.; Lulandala, L. Human influences on tree diversity and composition of a coastal forest ecosystem: The case of Ngumburuni forest reserve, Rufiji, Tanzania. *Int. J. For. Res.* **2013**, 2013, 1–7. [CrossRef]
- 58. Gebrehiwot, K.; Hundera, K. Species composition, plant community structure and natural regeneration status of Belete moist evergreen montane forest, Oromia regional state, Southwestern Ethiopia. *Momona Ethiop. J. Sci.* **2014**, *6*, 97. [CrossRef]
- 59. Chen, J.; Tang, H. Effect of grazing exclusion on vegetation characteristics and soil organic carbon of Leymus chinensis grassland in northern China. *Sustainability* **2016**, *8*, 56. [CrossRef]
- 60. Osman, E.M.H.; Idris, E.Z.A. Species Dynamics and Potential Disturbances in El Nour Natural Forest Reserve, Sudan. *J. For. Prod. Ind.* **2012**, *1*, 10–20.
- 61. Ibrahim, E.; Hassan, T. Factors Affecting Natural Regeneration and Distribution of Trees Species in El-Nour Natural Forest Reserve. *J. Nat. Resour. Environ. Stud.* **2015**, 6456, 16–21.
- 62. Romijn, E.; Lantican, C.B.; Herold, M.; Lindquist, E.; Ochieng, R.; Wijaya, A.; Murdiyarso, D.; Verchot, L. Assessing change in national forest monitoring capacities of 99 tropical countries. *For. Ecol. Manag.* 2015, 352, 109–123. [CrossRef]
- 63. Yousif, R.A. Abundance, Mayas preference and distribution of Birds in Dinder national park, Sudan. World's Vet. J. 2012, 2, 27–32.
- 64. Saaid, A.A.; Mohammed, A.E.; Sara, A.M.; Samia, H.A. Strobiloestrus clarkii in Redunca redunca at Dinder National Park. *Asian J. Appl. Sci.* **2019**, *12*, 7–14.
- 65. Wang, S.; Fan, J.; Li, Y.; Huang, L. Effects of grazing exclusion on biomass growth and species diversity among various grassland types of the Tibetan Plateau. *Sustainability* **2019**, *11*, 1705. [CrossRef]
- 66. Dufour-Dror, J.-M. Influence of cattle grazing on the density of oak seedlings and saplings in a Tabor oak forest in Israel. *Acta Oecolo.* **2007**, *31*, 223–228. [CrossRef]
- 67. Lopez-Sanchez, A.; Sdhroeder, J.; Roig, S.; Sobral, M.; Dirzo, R. Effects of cattle management on oak regeneration in northern Californian Mediterranean oak woodlands. *PLoS ONE* **2014**, *9*, 1–9. [CrossRef]
- 68. Hernández, M.P.G.; Silva-Pando, F.J. Grazing effects of ungulates in a Galician oak forest (northwest Spain). *For. Ecol. Manag.* **1996**, *88*, 65–70. [CrossRef]

Plants 2021, 10, 483 18 of 18

69. McEvoy, P.M.; McAdam, J.H.; Mosquera-Losada, M.R.; Rigueiro-Rodríguez, A. Tree regeneration and sapling damage of pedunculate oak Quercus robur in a grazed forest in Galicia, NW Spain: A comparison of continuous and rotational grazing systems. *Agrofor. Syst.* **2006**, *66*, 85–92. [CrossRef]

- 70. Thom, D.; Seidl, R. Natural disturbance impacts on ecosystem services and biodiversity in temperate and boreal forests. *Biol. Rev. Camb. Philos. Soc.* **2016**, *91*, 760–781. [CrossRef]
- 71. Mwakosya, J.; Mligo, C. The impacts of anthropogenic activities on the vegetation communities and structure in the western part of Rungwe forest reserve, Tanzania. *Tanzania J. Sci.* **2014**, *40*, 60–78.
- 72. Carmona, C.P.; Azcárate, F.M.; Oteros-Rozas, E.; González, J.A.; Peco, B. Assessing the effects of seasonal grazing on holm oak regeneration: Implications for the conservation of Mediterranean dehesas. *Biol. Conserv.* **2013**, *159*, 240–247. [CrossRef]
- 73. Mahgoub, A.A.M. Changes in Vegetation Cover and Impacts of Human Population in Dinder National Park, Sudan During the Period from 1972 to 2013; Sudan Academy of Science (SAS): Khartoum, Sudan, 2014.
- 74. Okia, C.A. Balanites Aegyptiaca: A Resource for Improving Nutrition and Income of Dryland Communities in Uganda; Bangor University: Bangor, Wales, UK, 2013; Volume 53.
- 75. Ligate, E.J.; Wu, C.; Chen, C. Investigation of tropical coastal forest regeneration after farming and livestock grazing exclusion. *J. For. Res.* 2019, 30, 1873–1884. [CrossRef]
- 76. Beche, D.; Gebeyehu, G.; Feyisa, K. Indigenous utilization and management of useful plants in and around Awash National Park, Ethiopia. *J. Plant Biol. Soil Health* **2016**, *3*, 1–12.
- 77. Li, S.; Yu, F.; Werger, M.J.A.; Dong, M.; Ramula, S.; Zuidema, P.A. Understanding the effects of a new grazing policy: The impact of seasonal grazing on shrub demography in the Inner Mongolian steppe. *J. Appl. Ecol.* **2013**, *50*, 1377–1386. [CrossRef]
- 78. Zamora, R.; Gómez, J.M.; Hódar, J.A.; Castro, J.; García, D. Effect of browsing by ungulates on sapling growth of Scots pine in a mediterranean environment: Consequences for forest regeneration. *For. Ecol. Manag.* **2001**, *144*, 33–42. [CrossRef]
- 79. Sher, H.; Ahmed, A.; Eleyemeni, M.; Fazl-i-Hadi, S.; Sher, H. Impact of the Nomadic Grazing on Medicinal Plants Diversity in Miandam, Swat-Pakistan. *Am. J. Sustain. Agric.* **2010**, *4*, 152–159.
- 80. Krzic, M.; Newman, R.F.; Trethewey, C.; Bulmer, C.E.; Chapman, B.K. Cattle grazing effects on plant species composition and soil compaction on rehabilitated forest landings in central interior British Columbia. *J. Soil Water Conserv.* **2006**, *61*, 137–144.
- 81. Riginos, C.; Young, T.P. Positive and negative effects of grass, cattle, and wild herbivores on Acacia saplings in an East African savanna. *Oecologia* **2007**, *153*, 985–995. [CrossRef] [PubMed]
- 82. Riginos, C.; Grace, J.B.; Augustine, D.J.; Young, T.P. Local versus landscape-scale effects of savanna trees on grasses. *J. Ecol.* **2009**, 97, 1337–1345. [CrossRef]
- 83. Hassaballah, K.E.A. Land Degradation in the Dinder and Rahad Basins: Interactions between Hydrology, Morphology and Ecohydrology in the Dinder Nationalpark, Sudan. Ph.D. Thesis, Delft University of Technology, Delft, The Netherland, 2020.
- 84. Hassaballah, K.; Mohamed, Y.A.; Uhlenbrook, S. The Mayas wetlands of the Dinder and Rahad: Tributaries of the Blue Nile Basin (Sudan). In *The Wetland Book*; Springer: Dordrecht, The Netherland, 2016; pp. 1–13. [CrossRef]
- 85. Papadopoulos, A.; Pantera, A.; Fotiadis, G.; Papaspyropoulos, K.; Mantzanas, K.; Papanastasis, V.P. Effects of grazing and understorey clearing on regeneration of a valonia oak silvopastoral system in Western Greece. *CEST* **2017**, *15*, 1–4.
- 86. Ibrahim, E.; Osman, E.; Idris, E.; Yousif, T. Linear and Non-Linear Regression Equations for Estimating the Crown Diameter of Three Sudanese Edible Trees. *J. For. Prod. Ind.* **2015**, *4*, 44–52.
- 87. Ibrahim, E.; Osman, E. Diameter at Breast Height-Crown Width Prediction Models for Anogeissus Leiocarpus (DC.) Guill & Perr and Combretum Hartmannianum Schweinf. *J. For. Prod. Ind.* **2014**, *3*, 191–197.
- 88. Ibrahim, E.; Osman, E.; Idris, E. Modelling the Relationship between Crown width and Diameter at Breast Height for Naturally grown Terminalia tree species. *J. Nat. Resour. Environ. Stud.* **2014**, *6456*, 42–49.
- Bekele, A. Useful Trees and Shrubs of Ethiopia: Identification, Propagation and Management in 17 Agro-Ecological Zones; Tengnas, B., Kelbesa, E., Demissew, S., Maundu, P., Eds.; World Agroforestry Centre: East Africa Region, Nairobi Kenya, 2007; ISBN 9966896031.
- 90. Hernández, A.S.M.; González, M.F.A.; Martínez, V.A.; Posadas, M.D.H.; Aldrete, A.; Díaz, C.E. Structure, richness and diversity of tree species in a tropical deciduous forest of Morelos. *Rev. Mex. Ciencias For.* **2018**, *9*, 131–156.