



# Biodiversity of macrophyte communities and associated aquatic organisms in lakes of the Vologda Region (north-western Russia)

Dmitriy A. Philippov<sup>‡</sup>, Ksenya N. Ivicheva<sup>§</sup>, Nadezhda N. Makarenkova<sup>§</sup>, Igor V. Filonenko<sup>§</sup>, Aleksandra S. Komarova<sup>‡</sup>

‡ Papanin Institute for Biology of Inland Waters Russian Academy of Sciences, Borok, Russia § Vologda branch of the Russian Federal Research Institute of Fisheries and Oceanography, Vologda, Russia

Corresponding author: Dmitriy A. Philippov (philippov\_d@mail.ru)

Academic editor: Dmitry Schigel

Received: 04 Nov 2021 | Accepted: 20 Dec 2021 | Published: 20 Jan 2022

Citation: Philippov DA, Ivicheva KN, Makarenkova NN, Filonenko IV, Komarova AS (2022) Biodiversity of macrophyte communities and associated aquatic organisms in lakes of the Vologda Region (north-western Russia). Biodiversity Data Journal 10: e77626. <u>https://doi.org/10.3897/BDJ.10.e77626</u>

# Abstract

#### Background

This paper provides current data on the biodiversity of boreal lakes of the Vologda Region (north-western Russia), including macrophytes (vascular plants and macroscopic algae) and macrophyte inhabitants (invertebrates and microalgae). The raw data, given in two datasets (Sampling event dataset and an Occurrence dataset) and presented in the form of GBIF-mediated data, were collected from 139 lakes (macrophytes between 2005 and 2021, macrophyte inhabitants between 2014 and 2020). The dataset contains materials on the diversity of vascular plants (Tracheophyta, 3225 occurrences; Bryophyta, 155; Marchantiophyta, 16), macro- and microalgae (Ochrophyta, 546 occurrences; Chlorophyta, 193; Charophyta, 153; Cyanobacteria, 139; Cryptophyta, 86; Myzozoa, 33; Euglenozoa, 27; Rhodophyta, 8; Bigyra, 1) and aquatic invertebrates (Arthropoda, 1408 occurrences; Annelida, 487; Mollusca, 263; Platyhelminthes, 36; Cnidaria, 11). This paper summarises previously unpublished materials in a standardised form.

#### New information

The paper summarises the data collected during the long-term phytodiversity studies in a series of lakes of different types (Vologda Region, north-western Russia). Data on algae and invertebrates diversity were obtained in 60 different plant communities of aquatic, semi-aquatic and coastal plants or their combinations. A total of 6787 occurrences were included in the dataset, published in the global biodiversity database (GBIF) for the first time. According to the GBIF taxonomic backbone, the dataset comprised 837 taxa, including 711 lower-rank taxa (species, subspecies, varieties, forms). New records of 47 species rare and protected in the Vologda Region are given: 43 species of plants, three species of animals and one species of Cyanobacteria.

## Keywords

Russia, Eastern Europe, Vologda Region, Vozhe Lake, Kubenskoe Lake, small lakes, macrophytes, microalgae, aquatic invertebrates, occurrences, sampling event, dataset, data paper, rare species

## Introduction

The studies of macrophytes in lakes of the Vologda Region have a relatively short history (Philippov 2010). In the 1960s and 70s, beyond the local studies of individual lakes, two large complex limnological expeditions occurred. The first expedition ("ozernaya ekspeditsiya") operated from 1969 to 1975 and managed to study 275 small lakes located mainly in the western part of the Vologda Region. It was organised by the Vologda State Pedagogical Institute and led by ichthyologist Lev A. Zhakov (later, continued by German A. Vorobyev). The main results of this expedition were presented in reports and a few publications (Vorobyev 1973, Vorobyev 1977, Lyapkina and Shevelev 1981). Studies of macrophytes and their communities were carried out by Roman V. Bobrovskiy or under his supervision; however, the main results remained unpublished or were presented in a very brief form (Philippov et al. 2019). The second major expedition ("Vologodsko-Arkhangelskaya ekspeditsiya") was organised by the Institute of Limnology of the Academy of Sciences USSR. Its leader was Igor M. Raspopov, who was also responsible for macrophyte research. In 1972-1974, Kubenskoe Lake and Vozhe Lake were studied and, in 1974-1977, Beloe Lake. Later, the results of botanical research were summarised (Raspopov 1985).

Our studies of macrophytes were carried out between 2005 and 2021. Both large, Kubenskoe Lake and Vozhe Lake and a long series of small lakes of various sizes and genesis were studied. Some data on the macrophytes in the lakes of the Vologda Region were published previously in the research articles (Philippov and Czhobadze 2015, Sadokov and Philippov 2017, Chernova et al. 2019) and short notes on the findings of macrophyte species, rare or new to the area (Afonina et al. 2010, Abolin et al. 2011, Chemeris et al. 2011, Bobrov and Philippov 2012, Sofronova et al. 2012, Sofronova et al.

2017, Sofronova et al. 2018, Philippov et al. 2016, Leostrin et al. 2018, Vishnyakov and Philippov 2018, Levashov et al. 2019, Vishnyakov et al. 2021). Finally, macrophyte data were summarised in the GBIF occurrence dataset (Philippov and Komarova 2021).

Macrophytes are an essential habitat for invertebrates and algae. Invertebrates utilise aquatic plants as a direct food source (Gregg and Rose 1982, Gregg and Rose 1985), shelter from predators (Harrod 1964), spawning grounds (Keast 1984), attachment sites or feeding grounds in the case of periphyton-consuming animals (Cattaneo et al. 2008). Therefore, the composition and development of macrophyte communities, as well as architecture of their leaves, the growth habit of the plant and the presence of chemical inhibitors in the plant tissue may affect the invertebrate abundance, diversity and community composition (Talbot and Ward 1987, Balci and Kennedy 2003). The studies of macrophyte communities' inhabitants in the Vologda Region are scarce (Philippov 2010); therefore, the data we collected and summarised in the sampling event dataset (Philippov et al. 2021) have scientific novelty and are of considerable interest to hydrobiologists.

# **Project description**

**Title:** Diversity, distribution, ecology, biology of aquatic and semi-aquatic plants in the European North

Personnel: Dmitriy A. Philippov

## Sampling methods

**Study extent:** A list of records of macrophytes and macrophyte inhabitants (invertebrates and microalgae) in lakes of the Vologda Region is presented. By macrophytes, we understood macroscopic plants, regardless of their taxonomic position and ecological characteristics. Macrophytes include vascular plants, mosses, liverworts and large multicellular algae (Papchenkov et al. 2003). We determined the flora of lakes as aquatic species and species directly related to the aquatic environment (helophytes, plants of the water's edge, amphibious plants, hygrophytes, plants of drying sandbanks).

**Sampling description:** Field studies were carried out from June to October, mainly during the greatest development of macrophytes (July and August). The composition of the flora of lakes was established during route field studies. We studied all accessible microhabitats in the lakes and their coastal parts, including those differing in current velocity, sediments, depths and macrophyte canopy development. When investigating small lakes, from 0.05 to 0.1 km<sup>2</sup>, a route was made by walking around a lake or going around by boat along the entire coastline. In larger lakes, floristic studies were conducted at several reference sites, located mainly in highly-developed macrophyte communities. For hydrobiological studies, sampling was performed at model sites only.

Quality control: The data were collected and identified by scientists from the Papanin Institute for Biology of Inland Waters Russian Academy of Sciences and the Vologda Branch of the Russian Federal Research Institute of Fisheries and Oceanography. The accuracy of the determination of some samples was confirmed by systematics from the Institute of Biology of Komi Scientific Centre of the Ural Branch of the Russian Academy of Sciences, Institute of Biology of Karelian Research Centre of the Russian Academy of Sciences (Russian Federation) and the University of Warmia and Mazury in Olsztyn (Poland).

Step description: Research problem formulation.

Logistic issues resolution, including the choice of routes, water objects, time and duration of work.

Field stage: obtaining samples and other original materials on the diversity of macrophytes, aquatic algae and invertebrates.

(a) Macrophytes. In the field, pictures of plants and floristic lists were made, some species were collected in a herbarium; several hydrochemical parameters (water temperature, total dissolved solids, pH and electrical conductivity) were measured using portable devices (Philippov et al. 2017).

(b) Algae. Samples were taken with a 1-litre Patalas bathometer from three layers of the water column in macrophyte communities. For microalgae sedimentation, water samples were treated with Lugol's iodine solution for 10–14 days to obtain the final volume of 25 ml (Kuzmin 1975).

(c) Aquatic invertebrates. The study of invertebrates in macrophyte communities was conducted by preparing washed-off samples from plants (Mitropolskiy and Mordukhai-Boltovskoi 1975b) and by sampling sediments in the same communities (Mitropolskiy and Mordukhai-Boltovskoi 1975a). Sediment sampling was carried out from a boat by a threetimes lifting of a GR-91 rod bottom-grab (sampling area 0.007 m<sup>2</sup>) or a one-time lifting of the Petersen dredge (sampling area 0.025 m<sup>2</sup>). At each sampling site, sediment samples were washed straight away through a sieve with a 250 µm mesh. After that, sediment samples were placed in plastic containers and preserved in 40% formaldehyde solution. Epiphyton samples (zoophytos) collection was slightly different from one macrophyte communities to the others. Submerged aquatic plants and aquatic plants with floating leaves were removed from the water, placed in a nylon sieve and washed out of all macroinvertebrates. In a sieve (250 µm mesh), all macroinvertebrates were separated from the plant substrate by rinsing and mechanical separation; then plants were dried from moisture and weighed. In helophytes and hygrohelophytes, a part of plants submerged in water was used for analysis. The underwater part was first placed in a nylon sieve and washed, then weighed. Semi-aquatic plants (including those from floating mats) were taken from plots of 25 × 25 cm<sup>2</sup>; when sampling vascular plants, the entire overground part of a plant was cut off; when sampling mosses, the whole moss clumps were taken and placed in a sieve. After washing off, samples of invertebrates (sometimes with fragments of macrophytes) were placed in plastic containers and fixed with 40% formaldehyde solution. Aquatic mosses were placed in plastic containers without rinsing with water and fixed with 40% formaldehyde solution.

Data collection: analysis of samples not identified in the field or verification of the identification data by the experts.

(a) Macrophytes. The keys by Tzvelev (2000), Ignatov and Ignatova (2003), Ignatov and Ignatova (2004) and Lisitsyna et al. (2009) were used in the study. Herbarium materials were transferred for processing to the Herbarium of the Mire Research Group of Papanin Institute for Biology of Inland Waters Russian Academy of Sciences (MIRE).

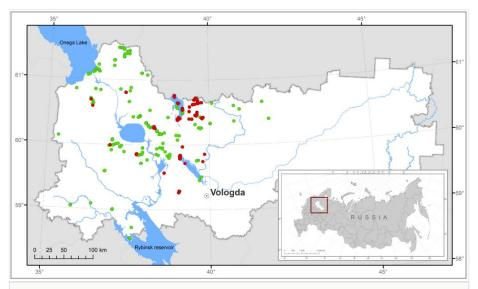
(b) Algae. Sedimented phytoplankton for qualitative and quantitative analysis was examined in a Nageotte counting chamber (0.01 cm<sup>3</sup>) using a Mikmed-6 microscope (LOMO, Russia) at 640× magnification. The biomass of microalgae was calculated using direct counts of the volumes equated to geometric figures of cells. The specific weight of algae was conditionally taken equal to one (Kuzmin 1975). For damaged cells which were not used for the biomass count, a value of 1 was assigned in the column Organism quantity. Taxonomic identification was made to the closest possible low-rank taxon using all keys and summaries available: Kiselev (1954), Ettl (1978), Komárek and Fott (1983), Starmach (1985), Krammer and Lange-Bertalot (1991a), Krammer and Lange-Bertalot (1991b), Komárek and Anagnostidis (1998), Komárek and Anagnostidis (2005), Palamar-Mordvintseva (2003), Vetrova (2004), Coesel and Meesters (2007), Komárek (2013) etc.

(c) Aquatic invertebrates. All specimens were identified with an MBS-10 stereoscopic microscope and a Mikmed-6 microscope (LOMO, Russia) using all keys and summaries available: Kutikova and Starobogatov (1977), Tsalolikhin (1994), Tsalolikhin (2001), Tsalolikhin (2016), Narchuk et al. (1997), Narchuk and Tumanov (2000)etc. Specimens of each species were dried with filter paper and weighed using Shimadzu AUX-120 scales (Japan) with 0.0001 g accuracy. Moss mats were cleared of all invertebrates, dried on filter paper and weighed. Quantity and biomass counts of sediment-associated invertebrates were made by 1 m<sup>2</sup> (g/m<sup>2</sup>). In washed-off samples, quantity and biomass counts were made by 1 kg of macrophyte wet weight (g/kg).

Records list compilation. The dataset fields' names were chosen according to Darwin Core (Wieczorek et al. 2012) and include the following: «occurrenceID», «basisOfRecord», «scientificName», «eventID», «eventDate», «taxonRank», «kingdom», «phylum», «class», «habitat», «samplingProtocol», «sampleSizeValue», «order», «family», «genus», «sampleSizeUnit», «individualCount», «organismQuantity», «organismQuantityType», «decimalLatitude», «decimalLongitude», «geodeticDatum», «coordinate UncertaintyInMetres», «coordinatePrecision», «countryCode», «country», «stateProvince», «county», «locality», «vear», «month», «day», «recordedBy», «identifiedBy», «dateIdentified», «associatedReferences». Georeferencing was made using a GPS navigator or Google maps. For macrophytes, coordinates accuracy was maintained in a 30-250 m range, rarely greater; for other groups of aquatic organisms, 50 m. Coordinates were determined to the fourth digit. In all cases, the WGS-84 coordinate system was used.

## Geographic coverage

**Description:** Vologda Region is situated in the north-western part of Russia within the northern part of the East European Plain (Fig. 1). The length of the region from the north to the south is 350 km (N 58°29', N 61°35'), from west to east – 700 km (E 34°43', E 47°09'). The area of the Vologda Region is 145.7 km<sup>2</sup>. The Region is located on the border of the southern and middle taiga subzones. The ground surface heights vary from 33 to 304 m above sea level; therefore, the morphological complexes of lowlands, medium-altitude plains and low elevations can be found in the Region (Vorobyev 2007).



#### Figure 1. doi

Study area and sampling localities. Occurrences of macrophytes in lakes are shown as green circles, other aquatic organisms – red circles.

The hydrographic network of the Region is very diverse. About 20 thousand watercourses flow in the Region, belonging to three basins of global flow: the White Sea (70% of basin area), the Baltic Sea (8%) and the Caspian Sea (22%) (Filenko 1966). Several water reservoirs were built in the Vologda Region; Rybinsk Reservoir and Sheksna Reservoir are the largest and well-known (Vorobyev 2007). The Region is significantly paludified; more than 17% of the area is covered with mires of various types (Filonenko and Philippov 2013).

There are over five thousand lakes in the Vologda Region, most located in its western part. In the north-western districts of the Region, the total area of lakes in a district ranges from 3% to 10% of the district's area; to the east and southeast of the border of the last glaciation, the indices do not exceed 2% and, in some eastern districts of the region, it is only a fraction of a percent. The total area of lakes in the region is 4.3 thousand km<sup>2</sup> or about 3% of the Region's territory. A relatively small number of lakes (only 25) with a water

surface of more than 10 km<sup>2</sup> comprise 84% of the total area of lakes. Lakes of glacialtectonic origin (Lakes Onega, Beloe, Vozhe and Kubenskoe) make up this group of lakes. The absolute majority of lakes are small (water surface area less than 0.1 km<sup>2</sup>). Lakes with a water surface area of 0.01 to 0.1 km<sup>2</sup> account for 5.5% of the total area of lakes in the Region. The group of small lakes includes forest drainless lakes, floodplain oxbow lakes, intra-mire lakes and karst lakes (Antipov 1981).


The main reason for such a distribution of lakes across the Region is the time since the glaciation. The north-western areas of the Region, later freed from the glacier, retained the features of young relief with numerous inter-hill and inter-ridge depressions, which were filled with glacial waters. As the glacier retreated, thaw waters formed periglacial and postglacial reservoirs in the depressions. Following a decrease in the water level and vegetation development in water bodies, some of them turned into vast paludified lowlands (for example, the Mologo-Sheksninskaya lowland). Other water bodies have significantly decreased in size, but remained in the lowlands in the form of vestigial shallow lakes (Vorobyev 1973).

Most of the lakes in the Region are shallow. Relict water bodies of glacial-lake plains have shallow depths (for example, the average depth of Lake Vozhe is 1.8 m, Lake Kubenskoe 2.5 m). The deepest lakes are located in moraine-hilly landscapes: Lake Sodoshnoe (40 m), Lake Ferapontovskoe (27 m), Lake Siverskoe (26 m) and Lake Svyatoe (25 m). A thermal regime with distinct direct temperature stratification in summer and reverse stratification in winter is observed only in the deepest lakes. These lakes are characterised by the highest values of the heat budget (5–7 kcal/cm<sup>2</sup>) and the temperature of the bottom water layer is below 10°C in summer. Lakes with unclear and unstable stratification, a bottom temperature above 10–15°C and a lower heat budget are much more common. The beginning of lake ice-covering usually falls in the first third of November. As a rule, the opening occurs in the first third of May. The lakes are covered in ice for 160–175 days on average, usually longer than rivers (Filenko 1966, Antipov 1981, Vorobyev 2007).

All the lakes in the Vologda Region are freshwater lakes with TDS values within the zonal norm, of bicarbonate-calcium composition as a rule. Mostly, lake waters are neutral or slightly alkaline (pH 6.9–7.5), favourable for aquatic organisms (Vorobyev and Korobeynikova 1981). On the other hand, intra-mire lakes have a wide pH range, more often slightly acidic or acidic (pH 4.2–6.5) (Komov and Stepanova 1994, Philippov and Yurchenko 2020).


Lakes in the Vologda Region have a different degree, character and intensity of macrophyte covering, closely related to landscape and limnological conditions (Vorobyev 1977, Sadokov and Philippov 2017).

Photographs of some studied lakes and macrophyte communities are given below (Figs 2, 3, 4, 5, 6, 7, 8, 9, 10, 11, 12, 13, 14).




#### Figure 2. doi

An example of a lake with a forested drainage basin, Svyatoe lake (Vologda Region, Russia). Photo by Dmitriy A. Philippov (2019).




## Figure 3. doi

An example of small intra-mire lakes connected by a river, Lapovskoe-2 Lake (background), Lapovskoe-1 Lake (foreground) and Lapovka River (Vologda Region, Russia). Photo by Dmitriy A. Philippov (2020).



#### Figure 4. doi

An example of a river-type lake, Dolgoe Lake (Vologda Region, Russia). Photo by Dmitriy A. Philippov (2018).



#### Figure 5. doi

An example of a paludified lake, overgrown by floating mats, Ozeretskoe Lake (Vologda Region, Russia). Photo by Dmitriy A. Philippov (2020).



## Figure 6. doi

An intra-mire lake, Monozero Lake (Vologda Region, Russia). Photo by Dmitriy A. Philippov (2018).




## Figure 7. doi

An intra-mire lake, Korovye Lake (Vologda Region, Russia). Photo by Dmitriy A. Philippov (2019).



#### Figure 8. doi

Belt-like overgrowth with *Menyanthes trifoliata*, *Carex rostrata*, *Equisetum fluviatile*, *Nuphar lutea* in Svyatoe Lake (Vologda Region, Russia). Photo by Dmitriy A. Philippov (2019).




## Figure 9. doi

Helophyte communities (*Phragmites australis* and *Schoenoplectus lacustris*) in Korgozero Lake (Vologda Region, Russia). Photo by Dmitriy A. Philippov (2018).



#### Figure 10. doi

*Nuphar lutea* communities in Chaykino Lake (Vologda Region, Russia). Photo by Dmitriy A. Philippov (2011).



## Figure 11. doi

*Nymphaea candida* communities in Borovskoe Lake (Vologda Region, Russia). Photo by Dmitriy A. Philippov (2019).



## Figure 12. doi

*Schoenoplectus lacustris* communities in Kovzhskoe Lake (Vologda Region, Russia). Photo by Dmitriy A. Philippov (2011).



#### Figure 13. doi

*Phragmites australis* communities in Vozhe Lake (Vologda Region, Russia). Photo by Aleksandra S. Komarova (2018).



#### Figure 14. doi

*Menyanthes trifoliata* communities in Laynozero Lake (Vologda Region, Russia). Photo by Dmitriy A. Philippov (2012).

Coordinates: 59.264 and 60.804 Latitude; 36.305 and 39.849 Longitude.

## Taxonomic coverage

**Description:** This dataset provides current data on vascular plants, cryptogams, microalgae and aquatic invertebrates in lakes of the Vologda Region. The list contains records on Animalia (5 phyla, 7 classes, 22 orders, 64 families), Bacteria (1 phylum, 1 class, 4 orders, 11 families), Chromista (4 phyla, 7 classes, 28 orders, 40 families), Plantae (6 phyla, 15 classes, 48 orders, 81 families) and Protozoa (1 phylum, 1 class, 1 order, 2 families) species. Overall, the dataset comprises 837 taxa, including 711 lower-rank taxa (species, subspecies, varieties, forms).

Rank	Scientific Name
kingdom	Animalia
kingdom	Bacteria
kingdom	Chromista
kingdom	Plantae
kingdom	Protozoa

Taxa included:

# Temporal coverage

Notes: 2005 to 2021

## Usage licence

Usage licence: Other

**IP rights notes:** This work is licensed under a Creative Commons Attribution (CC-BY) 4.0 License.

## Data resources

**Data package title:** Data on the biodiversity of macrophyte communities and associated aquatic organisms in lakes of the Vologda Region (north-western Russia)

**Resource link:** <u>https://www.gbif.org/dataset/6f0d0430-b719-4a2e-9bb0-20b35ba4bc6c;</u> https://www.gbif.org/dataset/a78dcaca-c58f-4525-a0de-76b7763f7a9f

Alternative identifiers: <a href="http://gbif.ru:8080/ipt/resource?r=macrophyte-vologda">http://gbif.ru:8080/ipt/resource?r=macrophytes-vologda-occurrences</a>

#### Number of data sets: 2

**Data set name:** Data on the biodiversity of macrophyte communities and associated aquatic organisms in lakes of the Vologda Region (North-Western Russia): algae and invertebrates

Character set: Sampling event dataset

Download URL: https://www.gbif.org/dataset/6f0d0430-b719-4a2e-9bb0-20b3 5ba4bc6c

Data format: Darwin Core

Data format version: 1.4

**Description:** This dataset provides current data on the biodiversity of boreal lakes of the Vologda Region (orth-western Russia), including macrophytes (vascular plants and macroscopic algae) and macrophyte inhabitants (invertebrates and microalgae). The data were collected from 139 lakes. The dataset contains materials on the diversity of vascular plants (Tracheophyta, 3225 occurrences; Bryophyta, 155; Marchantiophyta, 16), macro- and microalgae (Ochrophyta, 546 occurrences; Chlorophyta, 193; Charophyta, 153; Cyanobacteria, 139; Cryptophyta, 86; Myzozoa, 33; Euglenozoa, 27; Rhodophyta, 8; Bigyra, 1) and aquatic invertebrates (Arthropoda, 1408 occurrences; Annelida, 487; Mollusca, 263; Platyhelminthes, 36; Cnidaria, 11). A total of 6787 occurrences are included in the list.

Column label	Column description
eventID	Identifier of the event, unique for the dataset (MiReGr_Alg_xxx_SmLake_sxxxx; MiReGr_Alg_xxx_BigLake_sxxxx; MiReGr_Zoo_xxx_SmLake_xxxx; MiReGr_Zoo_xxx_BigLake_xxxx).
occurrenceID	Identifier of the record, coded as a global unique identifier.
eventDate	The date or interval during which an event occurred. For occurrences, this is the date when the event was recorded. A variable.
samplingProtocol	Reference with description of the method or protocol used during a sampling event. A variable (three options: "Kuzmin GV (1975) Phytoplankton. Species composition and abundance. In: Mordukhai-Boltovskoi PhD (Ed.) Methodology for the study of biogeocenoses of inland waters. Nauka, Moscow, 73-87 pp."; "Mitropolskiy VI, Mordukhai-Boltovskoi PhD (1975) Makrozoobenthos. In: Mordukhai-Boltovskoi PhD (Ed.) Methodology for the study of biogeocenoses of inland waters. Nauka, Moscow, 158-170 pp."; "Mitropolskiy VI, Mordukhai- Boltovskoi PhD (1975b) Biofouling, phytophilic biocenoses and planktobenthos. In: Mordukhai-Boltovskoi PhD (Ed.) Methodology for the study of biogeocenoses of inland waters. Nauka, Moscow, 171-178 pp.").
sampleSizeValue	A numeric value for a measurement of the area, weight or volume of a sample in a sampling event. A variable.
sampleSizeUnit	The unit of measurement of the size of a sample in a sampling event. A variable (three options: "kilogram"; "litre"; " $m^{2n}$ ).
decimalLatitude	The geographic latitude in decimal degrees of the geographic centre of the data sampling place.
decimalLongitude	The geographic longitude in decimal degrees of the geographic centre of the data sampling place.
geodeticDatum	The ellipsoid, geodetic datum or spatial reference system (SRS) upon which the geographic coordinates given in decimalLatitude and decimalLongitude are based. A constant ("WGS84").
coordinateUncertaintyInMetres	The maximum uncertainty distance in metres.
countryCode	The standard code for the Russian Federation according to ISO 3166-1-alpha-2 (RU).
country	Country name (Russian Federation).
stateProvince	Region ('oblast') name. The first-level administrative division. A constant ("Vologda Region").
county	District ('rayon') name. The second-level administrative division.
locality	The specific description of the place. This term may contain information modified from the original to correct perceived errors or to standardise the description. A variable (names of lakes).

habitat	A category or description of the habitat in which the Event occurred, in Russian.
year	The four-digit year in which the Event occurred, according to the Common Era Calendar.
month	The integer month in which the Event occurred.
day	The integer day of the month on which the Event occurred.
basisOfRecord	The specific nature of the data record in standard label of one of the Darwin Core A constant ("PreservedSpecimen").
scientificName	The full scientific name, with authorship and date information, if known.
taxonRank	The taxonomic rank.
kingdom	The full scientific name of the kingdom in which the taxon is classified.
phylum	The full scientific name of the phylum or division in which the taxon is classified.
class	The full scientific name of the class in which the taxon is classified.
order	The full scientific name of the order in which the taxon is classified.
family	The full scientific name of the family in which the taxon is classified.
genus	The full scientific name of the genus in which the taxon is classified.
individualCount	The number of individuals represented present at the time of the Occurrence.
organismQuantity	Number or enumeration value for the quantity of organisms.
organismQuantityType	The type of quantification system used for the quantity of organisms. A variable (three options: "mg/l"; "g/kg"; "g/m <sup>2</sup> ").
recordedBy	List of persons who collected field data.
identifiedBy	A person who assigned the Taxon to the subject.
dateIdentified	The date when the taxonomic identification happened.
language	A language of the resource (en   ru).
acceptedNameUsage	The full name, with authorship and date information, if known, of accepted taxon.
taxonomicStatus	The taxonomic status of a taxon. A variable (accepted or synonym).
taxonRemarks	Remarks regarding taxa.

Data set name: Data on the biodiversity of macrophyte communities and associated aquatic organisms in lakes of the Vologda Region (North-Western Russia): macrophytes

Character set: Occurrence dataset

Download URL: https://www.gbif.org/dataset/a78dcaca-c58f-4525-a0de-76b7763f7a9f

Data format: Darwin Core

#### Data format version: 1.2

Column label	Column description
occurrenceID	An identifier for the record, unique within this dataset. An abbreviation in the identifier' number (MiReGr_LakeBioDiv_xxxxx).
basisOfRecord	The specific nature of the data record in standard label of one of the Darwin Core. A constant ("HumanObservation").
scientificName	The full scientific name, with authorship and date information, if known.
eventDate	The date or interval during which an event occurred. For occurrences, this is the date when the event was recorded. A variable.
taxonRank	The taxonomic rank.
kingdom	The full scientific name of the kingdom in which the taxon is classified.
phylum	The full scientific name of the phylum or division in which the taxon is classified.
class	The full scientific name of the class in which the taxon is classified.
order	The full scientific name of the order in which the taxon is classified.
family	The full scientific name of the family in which the taxon is classified.
genus	The full scientific name of the genus in which the taxon is classified.
habitat	A category or description of the habitat in which the Event occurred.
decimalLatitude	The geographic latitude in decimal degrees of the geographic centre of the data sampling place.
decimalLongitude	The geographic longitude in decimal degrees of the geographic centre of the data sampling place.
geodeticDatum	The ellipsoid, geodetic datum or spatial reference system (SRS) upon which the geographic coordinates given in decimalLatitude and decimalLongitude are based A constant ("WGS84").
coordinateUncertaintyInMetres	The maximum uncertainty distance in metres.
coordinatePrecision	A decimal representation of the precision of the coordinates given in the decimalLatitude and decimalLongitude. A constant ("0.0001").
countryCode	The standard code for the Russian Federation according to ISO 3166-1-alpha-2 (RU).
country	Country name (Russian Federation).
stateProvince	Region ('oblast') name. The first-level administrative division. A constant ("Vologda Region").
county	District ('rayon') name. The second-level administrative division.

locality	The specific description of the place. This term may contain information modified from the original to correct perceived errors or to standardise the description. A variable (names of lakes).
year	The four-digit year in which the Event occurred, according to the Common Era Calendar.
month	The integer month in which the Event occurred.
day	The integer day of the month on which the Event occurred.
recordedBy	List of persons who collected field data.
identifiedBy	A person who assigned the Taxon to the subject.
dateIdentified	The date when the taxonomic identification happened.
associatedReferences	List of literature references associated with the occurrences.
acceptedNameUsage	The full name, with authorship and date information, if known, of accepted taxon.
taxonomicStatus	The taxonomic status of a taxon. A variable (accepted or synonym).

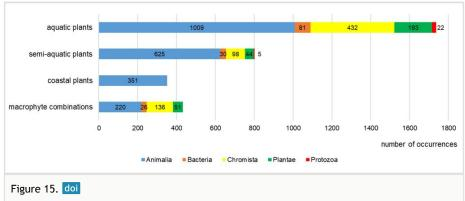
# Additional information

The paper provides materials on the diversity of vascular plants, macro- and microalgae and aquatic invertebrates. A total of 6787 occurrences are included in the list: Tracheophyta, 3225 occurrences; Bryophyta, 155; Marchantiophyta, 16; Ochrophyta, 546; Chlorophyta, 193; Charophyta, 153; Cyanobacteria, 139; Cryptophyta, 86; Myzozoa, 33; Euglenozoa, 27; Rhodophyta, 8; Bigyra, 1; Arthropoda, 1408; Annelida, 487; Mollusca, 263; Platyhelminthes, 36; Cnidaria, 11.

Based on 3464 occurrences (taxon per sampling site), the flora of lakes in the Vologda Region is represented by 243 low-rank taxa of macrophytes from 129 genera, 67 families, 40 orders, 11 classes and six phyla.

Macrophytes belong to different ecological groups, which can be combined into three ecotype groups: aquatic plants, semi-aquatic plants and coastal plants. Samples were collected both in macrophyte communities belonging to one ecotype group and in complex communities comprised of macrophytes from different ecotype groups. For the latter, a "macrophyte combinations" category was assigned.

The largest number of occurrences came from aquatic plants (1737 occurrences), with the highest values of occurrences of representatives of each kingdom (Fig. 15). Slightly fewer occurrences were in the communities of semi-aquatic plants (802) and macrophyte combinations (433). Finally, the smallest number of occurrences came from the communities of coastal plants (351).



Number of occurrences of aquatic organisms inhabiting the macrophyte communities of different ecotype groups.

The greatest number of lower-rank taxa (species, subspecies, variety, form) belonged to aguatic plants (379; Fig. 16). Similar values of lower-rank taxa came from the communities of semi-aquatic plants (191) and macrophyte combinations (163). The smallest amount of lower-rank taxa were found in coastal plants communities (81). The highest values of lower-rank taxa of each kingdom were registered in the communities of aquatic plants.

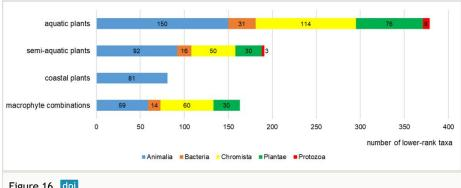


Figure 16. doi

Number of lower-rank taxa of aquatic organisms inhabiting the macrophyte communities of different ecotype groups.

Within each ecotype group, we investigated several ecological groups of macrophytes, based on the classification proposed by V.G. Papchenkov (2001). In our studies, samples were taken both in monodominant and complex communities. Occurrences distribution through different macrophyte communities, ecological groups and ecotype groups is given below (Table 1). The greatest number of occurrences came from communities of aquatic plants: Nuphar lutea (297), Fontinalis antipyretica (243), Persicaria amphibia (197), Potamogeton natans (174), Scorpidium scorpioides (126), Potamogeton lucens (104), semi-aquatic plants: Phragmites australis (269), Schoenoplectus lacustris (123) and coastal plants: Sphagnum sp. (102).

Aquatic organisms distribution (by number of occurrences) in different macrophyte communities in lakes of the Vologda Region.

Macrophyte communities	Animalia	Bacteria	Chromista	Fiantae	FIOLOZOa	Tota
Grand total	2205	137	666	288	27	3323
1. Aquatic plants	1009	81	432	193	22	1737
Macroalgae and aquatic mosses	395					395
Calliergon megalophyllum	19					19
Chara strigosa	7					7
Fontinalis antipyretica	243					243
Scorpidium scorpioides	126					126
Hydrophytes floating in the water	24					24
Stratiotes aloides	24					24
Submerged rooting hydrophytes	208	19	45	27	2	301
Elodea canadensis	45	4	13	4	1	67
Potamogeton gramineus	69					69
Potamogeton lucens	38	15	30	20	1	104
Potamogeton pectinatus	9					9
Potamogeton perfoliatus	22					22
Potamogeton praelongus	25		2	3		30
Rooting hydrophytes with leaves floating on the water	357	44	311	118	9	839
Nuphar lutea	158	9	99	28	3	297
Nuphar lutea+Potamogeton natans	3	5	25	8	1	42
Nymphaea candida	38	6	22	20		86
Persicaria amphibia	110	7	57	21	2	197
Persicaria amphibia+Nuphar lutea		4	8	4	1	17
Persicaria amphibia+Nymphaea candida	20		5	1		26
Potamogeton natans	28	13	95	36	2	174
Macroalgae and aquatic mosses and Submerged rooting hydrophytes	14					14
Elodea canadensis+Fontinalis antipyretica	14					14
Hydrophytes floating in the water and Rooting hydrophytes with leaves floating on the water		1	21	4	3	29
Stratiotes aloides+Potamogeton natans		1	21	4	3	29

Macrophyte communities	Animalia	Bacteria	Chromista	Plantae	Protozoa	Total
Submerged rooting hydrophytes and Rooting hydrophytes with leaves floating on the water	11	17	55	44	8	135
Nuphar lutea+Potamogeton lucens	11	7	13	6	1	38
Nuphar lutea+Potamogeton perfoliatus		10	42	38	7	97
2. Semi-aquatic plants	625	30	98	44	5	802
Short-grass helophytes	102					102
Butomus umbellatus	43					43
Equisetum fluviatile	9					9
Sparganium erectum	50					50
Tall-grass helophytes	281	26	74	36	4	421
Phragmites australis	157	24	54	32	2	269
Phragmites australis+Schoenoplectus lacustris	9					9
Schoenoplectus lacustris	95	2	20	4	2	123
Typha latifolia	20					20
Hygrohelophytes	190	4	24	8	1	227
Carex rostrata	50	4	24	8	1	87
Carex rostrata+Menyanthes trifoliata	36					36
Eleocharis palustris	78					78
Menyanthes trifoliata	26					26
Short-grass helophytes and Hygrohelophytes	31					31
Equisetum fluviatile+Carex rostrata	6					6
Equisetum fluviatile+Menyanthes trifoliata	25					25
Tall-grass helophytes and Hygrohelophytes	21					21
Typha latifolia+Carex rostrata+Menyanthes trifoliata	21					21
3. Coastal plants	351					351
Cryptogamic hygrophytes	351					351
Bryum sp.	83					83
Calliergon sp.	80					80
Calliergon sp.+Calliergonella cuspidata	71					71
Pseudobryum cinclidioides	15					15
Sphagnum sp.	102					102
4. Combinations	220	26	136	51		433
Aquatic plants and Semi-aquatic plants	155	23	128	41		347

Macrophyte communities	Animalia	Bacteria	Chromista	Plantae	Protozoa	Total
Macroalgae and aquatic mosses and Tall-grass helophytes	19					19
Phragmites australis+Chara aspera	19					19
Macroalgae and aquatic mosses and Hygrohelophytes	79					79
Carex rostrata+Fontinalis antipyretica	49					49
Carex rostrata+Menyanthes trifoliata+Fontinalis antipyretica	30					30
Rooting hydrophytes with leaves floating on the water and Short-grass helophytes	23	4	38	10		75
Equisetum fluviatile+Nuphar lutea		3	25	6		34
Equisetum fluviatile+Nuphar lutea+Nymphaea candida+Potamogeton natans		1	13	4		18
Equisetum fluviatile+Nymphaea candida+Nuphar lutea	23					23
Rooting hydrophytes with leaves floating on the water, Short-grass helophytes and Tall-grass helophytes	5					5
Phragmites australis+Equisetum fluviatile+Nuphar lutea	5					5
Rooting hydrophytes with leaves floating on the water, Short-grass helophytes and Hygrohelophytes		4	24	14		42
Equisetum fluviatile+Carex rostrata+Nuphar lutea+ Nymphaea candida		4	24	14		42
Rooting hydrophytes with leaves floating on the water and Tall-grass helophytes	29	7	45	11		92
Phragmites australis+Nuphar lutea	12	1	9	3		25
Schoenoplectus lacustris+Nuphar lutea	4					4
Schoenoplectus lacustris+Nymphaea candida	13	6	36	8		63
Rooting hydrophytes with leaves floating on the water and Hygrohelophytes		8	21	6		35
Carex rostrata+Nymphaea candida		3	7	4		14
Menyanthes trifoliata+Nymphaea candida		5	14	2		21
Aquatic plants, Semi-aquatic plants and Coastal plants	25	3	8	10		46
Submerged rooting hydrophytes, Hygrohelophytes and Cryptogamic hygrophytes	15					15
Carex rostrata+Myriophyllum verticillatum+ Calliergon sp.	15					15

Macrophyte communities	Animalia	Bacteria	Chromista	Plantae	Protozoa	Total
Rooting hydrophytes with leaves floating on the water, Hygrohelophytes and Herbaceous hygrophytes	10	3	8	10		31
Carex lasiocarpa+Menyanthes trifoliata+Nuphar lutea		3	8	10		21
Carex lasiocarpa+Menyanthes trifoliata+Nymphaea candida	10					10
Aquatic plants and Coastal plants	5					5
Submerged rooting hydrophytes and Cryptogamic hygrophytes	5					5
Sphagnum sp.+Utricularia intermedia	5					5
Semi-aquatic plants and Coastal plants	35					35
Hygrohelophytes and Cryptogamic hygrophytes	21					21
Carex rostrata+Calliergon sp.	21					21
Hygrohelophytes and Herbaceous hygrophytes	14					14
Carex lasiocarpa+Menyanthes trifoliata	14					14

In the studied lakes, 47 rare and protected species of plants, animals and Cyanobacteria were found. Amongst them, a stonewort (Chara strigosa), two species of quillworts (Isoetes echinospora, Isoetes lacustris) and a dragonfly (Anax imperator) are listed in the Red Data Book of the Russian Federation (Danilov-Danilyan 2001, Bardunov and Novikov 2008); 23 species are listed in the Red Data Book of the Vologda Region (Bolotova et al. 2010, Suslova et al. 2013, Anonymous 2015): Critically Endangered (CR) - Cornus suecica; Endangered (EN) - Carex buxbaumii, Lobelia dortmanna, Potamogeton crispus; Vulnerable (VU) - Batrachium circinatum, Myriophyllum alterniflorum, Nostoc pruniforme, Nuphar pumila, Nymphaea tetragona, Riccia canaliculata; Near Threatened (NT) - Drosera anglica, Molinia caerulea, Potamogeton friesii, Rhynchospora alba, Trichophorum alpinum [as Baeothryon alpinum (L.) Egor.], Utricularia minor; Least Concern (LC) - Carex pseudocyperus, Chara virgata, Ligularia sibirica, Moerckia flotoviana [as M. hibernica (Hook.) Gottsche], Senecio paludosus subsp. lanatus Holub [as S. tataricus Less.]; Data Deficient (DD) - Alisma gramineum, Dytiscus latissimus; another 20 species are rare in the Region and assigned with the status "biological control required": Batrachium trichophyllum, Betula humilis, Chara tomentosa, Gammarus lacustris, Harpanthus flotovianus, Hydrocharis morsus-ranae, Iris pseudacorus, Nitella flexilis, Nymphaea candida, Potamogeton berchtoldii, Potamogeton filiformis, Potamogeton praelongus, Rumex hydrolapathum, Salix lapponum, Scolochloa festucacea, Sparganium angustifolium, Sparganium natans, Stratiotes aloides, Typha angustifolia and Utricularia intermedia.

# Acknowledgements

We thank our colleagues who took part in the field studies, especially V.A. Philippov, M.Ya. Borisov, A.B. Czhobadze, A.N. Levashov and A.I. Tsvetkov and those who helped with the taxonomic identification of aquatic organisms, especially S. Czachorowski (University of Warmia and Mazury in Olsztyn, Poland), A.S. Sazhnev, V.S. Vishnyakov, A.A. Bobrov and E.V. Chemeris (IBIW RAS, Borok), M.A. Boychuk (IB KarRC RAS, Petrozavodsk), M.V. Dulin (IB Komi SC UB RAS, Syktyvkar) and A.N. Levashov (Center of Creativity, Vologda). We are grateful to Natalya Ivanova (Institute of Mathematical Problems of Biology RAS, Pushchino) for her help with dataset publication and editing.

This research was carried out within the framework of State Assignments to IBIW RAS (no. 121051100109-1 and 121051100099-5) and Vologda branch of the VNIRO. Field studies were partly performed with the financial support by Vologda branch of the Russian Geographical Society and the Russian Foundation for Basic Research (no. 14-04-32258, no. 16-04-00290, no. 18-04-00988).

We thank the Global Biodiversity Information Facility in collaboration with the Finnish Biodiversity Information Facility and Pensoft Publishers for providing the opportunity to publish this paper in the "Biota of Russia" collection.

## Author contributions

DAP: Conceptualisation, Investigation, Resources, Data Curation, Writing – Original Draft, Writing – Review & Editing, Project administration; KNI: Investigation, Writing – Original Draft; NNM: Investigation, Writing – Original Draft; IVF: Investigation, Writing – Original Draft; ASK: Investigation, Formal analysis, Visualisation, Writing – Original Draft, Writing – Review & Editing.

# References

- Abolin AA, Afonina OM, Andrejeva EN, Badmaeva NK, Bakalin VA, Belkina OA, Borovichev EA, Chemeris EV, Cherdantseva VY, Cherednichenko OV, Czernyadjeva IV, Doroshina GY, Dulin MV, Ibatullin AA, Ignatov MS, Ignatova EA, Kokoshnikova YS, Kotseruba VV, Konstantinova NA, Malashkina EV, Mamontov YS, Notov AA, Opmanis AG, Philippov DA, Potemkin AD, Reriha IS, Schestakova AA, Schilnikov DS, Sofronova EV, Susko UA, Teleganova VV, Tubanova DY (2011) New records. Arctoa 20: 247-268. [In Russian]. https://doi.org/10.15298/arctoa.20.20
- Afonina OM, Akatova TV, Andrejeva EN, Baisheva EZ, Belkina OA, Bezgodov AG, Borovichev EA, Boychuk MA, Czernyadjeva IV, Doroshina GY, Dulin MV, Fedosov VE, Ignatov MS, Ignatova EA, Konstantinova NA, Krivobokov LV, Kučera J, Kushnevskaya EV, Maksimov AI, Maksimova TA, Mamontov YS, Notov AA, Philippov DA, Potemkin AD, Ryazanova DT, Savchenko AN, Schilnikov DS, Sofronova EV, Tubanova DY,

Urbanavichene IN, Urbanavichus GP, Volkova EM, Zheleznova GV, Zolotov VI (2010) New records. Arctoa 19: 259-288. [In Russian]. <u>https://doi.org/10.15298/arctoa.19.24</u>

- Anonymous (2015) Resolution of the government of Vologda Region from 24.02.2015 №125 «On approval of list of rare and endangered species (intraspecific taxa) plants and fungi, which feature in the Red Data Book of Vologda Region». Government of Vologda Region. [Постановление Правительства Вологодскойобласти №125 от 24.02.2015 «Об утверждении перечня (списка) редких и исчезающих видов (внутривидовых таксонов) растений и грибов, занесённых в Красную книгу Вологодской области». URL: https://vologda-oblast.ru/dokumenty/393552/
- Antipov NP (1981) Lakes landscapes of the Vologda Region. In: Lyapkina AA, Shevelev NN (Eds) Lake resources of the Vologda Region. Vologda State Pedagogical Institute, Vologda, 5-15 pp. [In Russian].
- Balci P, Kennedy JH (2003) Comparison of chironomids and other macroinvertebrates associated with *Myriophyllum spicatum* and *Heteranthera dubia*. Journal of Freshwater Ecology 18 (2): 235-247. <a href="https://doi.org/10.1080/02705060.2003.9664490">https://doi.org/10.1080/02705060.2003.9664490</a>
- Bardunov LV, Novikov VS (2008) Красная книга Российской Федерации (растения и грибы). [Red Data Book of Russian Federation (plants and fungi)]. KMK Scientific Press Ltd., Moscow, 855 pp. [In Russian]. [ISBN 978-5-87317-476-8]
- Bobrov AA, Philippov DA (2012) *Myriophyllum sibiricum* (Haloragaceae) in Vologda region. Vestnik of Saint Petersburg University. Biology 2: 25-30. [In Russian].
- Bolotova NL, Ivanter EV, Krivokhatsky VA (2010) Красная книга Вологодской области.
  Т. З. Животные. [Red Data Book of the Vologda Region. Vol. 3. Animals]. VGPU, Vologda, 215 pp. [In Russian]. [ISBN 978-5-91967-011-7]
- Cattaneo A, Galanti G, Gentinetta S, Susana A (2008) Epiphytic algae and macroinvertebrates on submerged and floating-leaved macrophytes in an Italian lake. Freshwater Biology 39 (4): 725-740. <u>https://doi.org/10.1046/j.1365-2427.1998.00325.x</u>
- Chemeris EV, Philippov DA, Bobrov AA (2011) Stoneworts (Charophyta) of water bodies in Vologda region. Vestnik of Saint Petersburg University. Biology 3: 37-42. [In Russian].
- Chernova AM, Czhobadze AB, Levashov AN, Philippov DA (2019) Flora of waterbodies of the Volga River Basin: additions and updates on the Vologda Region, Russia. Samarskaya Luka: Problems of Regional and Global Ecology 28 (1): 40-54. [In Russian]. <u>https://doi.org/10.24411/2073-1035-2018-10180</u>
- Coesel PF, Meesters J (2007) Desmids of the Lowlands. Mesotaeniaceae and Desmidiaceae of the European Lowlands. KNNV Publishing, Zeist, 351 pp. <u>https://doi.org/10.1163/9789004277922</u>
- Danilov-Danilyan VI (Ed.) (2001) Красная книга Российской Федерации (Животные). [Red Data Book of Russian Federation (Animals)]. AST Astrel, Moscow, 862 pp. [In Russian]. [ISBN 5-17-004878-5]
- Ettl H (1978) Xanthophyceae, 1. Teil. Süßwasserflora von Mitteleuropa 3: 1-531. [In German].
- Filenko RA (1966) Воды Вологодской области. [Waters of Vologda Region]. Leningrad State University Publ., Leningrad, 132 pp. [In Russian].
- Filonenko IV, Philippov DA (2013) Estimation of the area of mires in the Vologda Region. Trudy Instorfa 7: 3-11. [In Russian].
- Gregg WW, Rose FL (1982) The effects of aquatic macrophytes on the stream microenvironment. Aquatic Botany 14: 309-324. <u>https://doi.org/10.1016/0304-3770(82)90105-x</u>

- Gregg WW, Rose FL (1985) Influences of aquatic macrophytes on invertebrate community structure, guild structure, and microdistribution in streams. Hydrobiologia 128 (1): 45-56. <u>https://doi.org/10.1007/bf00008939</u>
- Harrod JJ (1964) The distribution of invertebrates on submerged aquatic plants in a Chalk Stream. The Journal of Animal Ecology 33 (2): 335-348. <u>https://doi.org/ 10.2307/2634</u>
- Ignatov MS, Ignatova EA (2003) Moss flora of the Middle European Russia. Vol. 1: Sphagnaceae – Hedwigiaceae. Arctoa 11 (s1): 1-608. [In Russian].
- Ignatov MS, Ignatova EA (2004) Moss flora of the Middle European Russia. Vol. 2: Fontinalaceae – Amblystegiaceae. Arctoa 11 (s2): 609-960. [In Russian].
- Keast A (1984) The introduced aquatic macrophyte, *Myriophyllum spicatum*, as habitat for fish and their invertebrate prey. Canadian Journal of Zoology 62 (7): 1289-1303. <u>https://doi.org/10.1139/z84-186</u>
- Kiselev IA (1954) Определитель пресноводных водорослей СССР. Вып. 6.
  Пирофитовые водоросли. [Identification manual of freshwater algae of USSR. Vol. 6: Pirrhophyta]. Sovetskaya Nauka, Moscow, 212 pp. [In Russian].
- Komárek J, Fott B (1983) Chlorophyceae (Grünalgaen). Ordnung: Chlorococcales. Die Binnengewasser 16 (7-1): 1-1044. [In German].
- Komárek J, Anagnostidis K (1998) Cyanoprocaryota. 1. Teil. Chroococcales. Süßwasserflora von Mitteleuropa 19/1: 1-548.
- Komárek J, Anagnostidis K (2005) Cyanoprokaryota. 2. Teil. Oscillatoriales. Süßwasserflora von Mitteleuropa. Bd 19/2: 1-759.
- Komárek J (2013) Cyanoprokaryota. 3 Teil. Heterocystous genera. Süßwasserflora von Mitteleuropa 19/3: 1-1130.
- Komov VT, Stepanova IK (1994) Hydrochemical characteristics of the lakes of the Darwinskiy Reserve. Transactions of Papanin Institute for Biology of Inland Waters RAS 70 (73): 31-42. [In Russian].
- Krammer K, Lange-Bertalot H (1986) Bacillariophyceae. Teil 1. Naviculaceae. Süsswasserflora von Mitteleuropa. Süsswasserflora von Mitteleuropa 2/1: 1-876.
- Krammer K, Lange-Bertalot H (1988) Bacillariophyceae. Teil 2. Bacillariaceae, Ephithemiaceae, Surirellaceae. Süsswasserflora von Mitteleuropa 2/2: 1-596. [In German].
- Krammer K, Lange-Bertalot H (1991a) Bacillariophyceae. Teil 3. Centrales,
  Fragilariaceae, Eunotiaceae. Süsswasserflora von Mitteleuropa 2/3: 1-599. [In German].
- Krammer K, Lange-Bertalot H (1991b) Bacillariophyceae. Teil 4. Achnanthaceae, Kritische Erganzungen Navicula (Lineolatae) and Gomphonema; Gesamtliteraturverzeichnis Teil 1-4. Süsswasserflora von Mitteleuropa 2/4: 1-433. [In German].
- Kutikova LA, Starobogatov YI (Eds) (1977) Определитель пресноводных беспозвоночных Европейской части СССР (планктон и бентос). [Keys to freshwater invertebrates of the European part of the USSR (plankton and benthos)]. Gidrometeoizdat, Leningrad, 511 pp. [In Russian].
- Kuzmin GV (1975) Phytoplankton. Species composition and abundance. In: Mordukhai-Boltovskoi PD (Ed.) Methodology for the study of biogeocenoses of inland waters. Nauka, Moscow, 73-87 pp. [In Russian].

- Leostrin AV, Efimova AA, Konechnaya GY, Philippov DA, Mel'nikov DG (2018) Additions to the flora of European Russia. Transactions of the Karelian Research Centre of the Russian Academy of Sciences 8: 15-25. [In Russian]. <u>https://doi.org/10.17076/bg741</u>
- Levashov AN, Zhukova NN, Romanovskiy AY, Komarova AS, Philippov DA (2019) New records of rare and protected vascular plants in the Vologda part of the Vaga River Basin. Phytodiversity of Eastern Europe 13 (3): 253-275. [In Russian]. <u>https://doi.org/ 10.24411/2072-8816-2019-10052</u>
- Lisitsyna LI, Papchenkov VG, Artemenko VI (2009) Флора водоёмов волжского бассейна. Определитель сосудистых растений. [Flora of water bodies of the Volga River Basin. Identification guide of vascular plants]. KMK Scientific Press Ltd., Moscow, 219 pp. [In Russian]. [ISBN 978-5-87317-554-3]
- Lyapkina AA, Shevelev NN (1981) Озёрные ресурсы Вологодской области. [Lake resources of the Vologda Region]. Vologda State Pedagogical Institute, Vologda, 151 pp. [In Russian].
- Mitropolskiy VI, Mordukhai-Boltovskoi PD (1975a) Macrozoobenthos. In: Mordukhai-Boltovskoi PD (Ed.) Methodology for the study of biogeocenoses of inland waters. Nauka, Moscow, 158-170 pp. [In Russian].
- Mitropolskiy VI, Mordukhai-Boltovskoi PD (1975b) Biofouling, phytophilic biocenoses and planktobenthos. In: Mordukhai-Boltovskoi PD (Ed.) Methodology for the study of biogeocenoses of inland waters. Nauka, Moscow, 171-178 pp. [In Russian].
- Narchuk EP, Tumanov DV, Tsalolikhin SY (Eds) (1997) Определитель пресноводных беспозвоночных России и сопредельных территорий. Т. 3. Паукообразные. Низшие насекомые. [Key to freshwater invertebrates of Russia and adjacent territories. Vol. 3. Apterygota, Arachnida]. Zoological Institute RAS, Saint Petersburg, 439 pp. [In Russian].
- Narchuk EP, Tumanov DV (Eds) (2000) Определитель пресноводных беспозвоночных России и сопредельных территорий. Т. 4. Двукрылые. [Key to freshwater invertebrates of Russia and adjacent territories. Vol. 4. Diptera]. Nauka, Saint Petersburg, 997 pp. [In Russian].
- Palamar-Mordvintseva GM (2003) Флора водорослей континентальных водоемов Украины: Десмидиевые водоросли. Вып. 1, ч. 1. [Algal flora of the continental water reservoirs of Ukraine: Desmidia algae. Vol. 1, part 1]. Akademperiodika, Kiev, 335 pp. [In Russian]. [ISBN 966-8002-56-3]
- Papchenkov VG (2001) Растительный покров водоёмов и водотоков Средней Волги. [Vegetation cover of waterbodies and watercourses of the Middle Volga]. TsMP MUBiNT, Yaroslavl, 213 pp. [In Russian]. [ISBN 5-93002-039-6]
- Papchenkov VG, Scherbakov AV, Lapirov AG (2003) Основные гидроботанические понятия и сопутствующие им термины: Проект. [Basic hydrobotanical concepts and associated terms: project]. Servis Press, Ryazan, 21 pp. [In Russian].
- Philippov DA (2010) Растительный покров, почвы и животный мир Вологодской области (ретроспективный библиографический указатель). [Plants, soils and animals of the Vologda Region (retrospective bibliographical index)]. Sad-Ogorod, Vologda, 217 pp. [In Russian]. [ISBN 978-5-9902079-2-9]
- Philippov DA, Czhobadze AB (2015) Macrophytes in the Vologda Region part of Lake Onega. Samarskaya Luka: problems of regional and global ecology 24 (2): 155-160. [In Russian].

- Philippov DA, Bobroff YA, Czhobadze AB, Levashov AN (2016) Lobelia dortmanna (Lobeliaceae) in the Vologda Region. Vestnik of Saint Petersburg University. Biology 1: 84-99. [In Russian]. <u>https://doi.org/10.21638/spbu03.2016.106</u>
- Philippov DA, Prokin AA, Przhiboro AA (2017) Методы и методики гидробиологического исследования болот: учебное пособие. [Methods and methodology of hydrobiological study of mires: tutorial]. University of Tyumen Publishing, Tyumen, 207 pp. [In Russian]. [ISBN 978-5-400-01377-5]
- Philippov DA, Levashov AN, Shevelev NN (2019) On the 100th anniversary of R.V. Bobrovskiy (1 VI 1919-17 XI 2005), Vologda Region botanist and teacher. Botanicheskii Zhurnal 14 (11): 1807-1820. [In Russian]. https://doi.org/10.31857/S0006813619110073
- Philippov DA, Yurchenko VV (2020) Data on chemical characteristics of waters in two boreal *Sphagnum* mires (North-Western Russia). Data in Brief 28: 104928. <u>https://doi.org/10.1016/j.dib.2019.104928</u>
- Philippov DA, Komarova AS (2021) Data on the biodiversity of macrophyte communities and associated aquatic organisms in lakes of the Vologda Region (North-Western Russia): macrophytes. 1.2. Papanin Institute for Biology of Inland Waters Russian Academy of Sciences. Release date: 2021-11-04. URL: <a href="https://doi.org/10.15468/g8g333">https://doi.org/10.15468/g8g333</a>
- Philippov DA, Ivicheva KN, Makarenkova NN, Filonenko IV, Komarova AS (2021) Data on the biodiversity of macrophyte communities and associated aquatic organisms in lakes of the Vologda Region (North-Western Russia): algae and invertebrates. 1.4.
   Papanin Institute for Biology of Inland Waters Russian Academy of Sciences. Release date: 2021-11-04. URL: <u>https://doi.org/10.15468/g8g33q</u>
- Raspopov IM (1985) Высшая водная растительность больших озёр Северо-Запада СССР. [Higher aquatic vegetation of large lakes in the north-west of the USSR]. Nauka, Leningrad, 197 pp. [In Russian].
- Sadokov DO, Philippov DA (2017) On overgrowing of mire lakes in Darwinskiy State Reserve. Transactions of Papanin Institute for Biology of Inland Waters RAS 79 (82): 183-188. [In Russian]. <u>https://doi.org/10.24411/0320-3557-2017-10062</u>
- Sofronova EV, Abakarova AS, Afonina OM, Badmaeva NK, Borovichev EA, Boychuk MA, Czernyadjeva IV, Doroshina GY, Dulin MV, Dyachenko AP, Fedosov VE, Ibatullin AA, Ignatov MS, Ignatova EA, Ivanova EI, Ivchenko TG, Kokoshnikova YS, Kozhin MN, Kuzmina EY, Maksimov AI, Maksimova TA, Malashkina EV, Mamontov YS, Moshkovskii SA, Notov AA, Philippov DA, Potemkin AD, Pisarenko OY, Preobrazhenskaja ES, Shafigullina NR, Taran GS, Teleganova VV, Teplov KY, Terentjeva EV, Tubanova DY, Zheleznova GV (2012) New bryophyte records. 1. Arctoa 21: 275-300. [In Russian]. https://doi.org/10.15298/arctoa.21.27
- Sofronova EV, Afonina OM, Borovichev EA, Boychuk MA, Doroshina GY, Fedosov VE, Ignatov MS, Ignatova EA, Kazanovsky SG, Kharsinov ZK, Konstantinova NA, Philippov DA, Pisarenko OY, Popova NN, Shafigullina NR, Tubanova DY, Yakimov AV, Zakharchenko DA, Zheleznova GV (2017) New bryophyte records. 8. Arctoa 26 (1): 214-224. [In Russian]. <u>https://doi.org/10.15298/arctoa.26.20</u>
- Sofronova EV, Afonina OM, Aznabaeva SM, Baisheva EZ, Bersanova AN, Bezgodov AG, Borovichev EA, Boychuk MA, Chemeris EV, Doroshina GY, Dulin MV, Dyachenko AP, Fedosov VE, Filippov IV, Garin EV, Grishutkin OG, Ignatov MS, Ignatova EA, Ivanova EI, Kolesnikova MA, Koroteeva TI, Kukurichkin GM, Kutenkov SA, Kuzmina EY, Lapshina ED, Lavrinenko OV, Maksimov AI, Pechenkina KO, Philippov DA, Pisarenko OY, Popova NN, Shchipanova EA, Sergeeva YM, Taran GS, Teleganova VV,

Zakharchenko DA (2018) New bryophyte records. 10. Arctoa 27 (1): 60-86. [In Russian]. https://doi.org/10.15298/arctoa.27.07

- Starmach K (1985) Chrysophyceae und Haptophyceae. VEB Gustav Fischer Verlag, Jena, 515 pp. [In German].
- Suslova TA, Czhobadze AB, Philippov DA, Shiryaeva OS, Levashov AN (2013) A second edition of the Red Data Book of the Vologda Region: revisions in the lists of protected and biological control required species of plants and fungi. Phytodiversity of Eastern Europe 7 (3): 93-104. [In Russian]. <u>https://doi.org/10.24411/2072-8816-2013-10022</u>
- Talbot JM, Ward JC (1987) Macroinvertebrates associated with aquatic macrophytes in Lake Alexandria, New Zealand. New Zealand Journal of Marine and Freshwater Research 21 (2): 199-213. <a href="https://doi.org/10.1080/00288330.1987.9516216">https://doi.org/10.1080/00288330.1987.9516216</a>
- Tsalolikhin SY (Ed.) (1994) Определитель пресноводных беспозвоночных России и сопредельных территорий. Т. 1. Низшие беспозвоночные. [Key to freshwater invertebrates of Russia and adjacent lands. Vol. 1. Lower invertebrates]. Zoological Institute RAS, Saint Petersburg, 448 pp. [In Russian].
- Tsalolikhin SY (Ed.) (2001) Определитель пресноводных беспозвоночных России и сопредельных территорий. Т. 5. Высшие насекомые. [Key to freshwater invertebrates of Russia and adjacent lands. Vol. 5. Higher insects]. Nauka, Saint Petersburg, 836 pp. [In Russian].
- Tsalolikhin SY (Ed.) (2016) Определитель зоопланктона и зообентоса пресных вод Европейской России. Т. 2. Зообентос. [Key to zooplankton and zoobenthos of fresh water in European Russia. Vol. 2: Zoobenthos]. KMK Scientific Press Ltd., Saint Petersburg, Moscow, 457 pp. [In Russian].
- Tzvelev NN (2000) Определитель сосудистых растений Северо-Западной России (Ленинградская, Псковская и Новгородская области). [Manual of the vascular plants of North-West Russia (Leningrad, Pskov and Novgorod provinces)]. St.-Petersburg State Chemical-Pharmaceutical Academy Press, Saint Petersburg, 781 pp. [In Russian]. [ISBN 5-8085-0077-X]
- Vetrova ZI (2004) Флора водорослей континентальных водоёмов Украины: Эвгленофитовые водоросли, Вып. 2. [Flora of algae of continental water bodies of Ukraine. Euglenophytical algae, Issue 2]. Lileia, Kiev, Ternopil, 272 pp. [In Russian]. [ISBN 966-656-061-5]
- Vishnyakov VS, Philippov DA (2018) New records of charophytes (Charales) from the Northern European Russia. Botanicheskii Zhurnal 103 (8): 1016-1031. [In Russian]. <u>https://doi.org/10.7868/S0006813618080070</u>
- Vishnyakov VS, Romanov RE, Komarova AS, Belyakov EA, Moseev DS, Churakova EY, Czhobadze AB, Philippov DA (2021) New charophyte records (Characeae) in European Russia. Botanicheskii Zhurnal 106 (1): 61-76. [In Russian]. <u>https://doi.org/10.31857/S0006813621010117</u>
- Vorobyev GA (1973) Ландшафтная типология малых озёр и возможности их хозяйственного использования (на примере западной части Вологодской области): Диссертация кандидата географических наук. [Landscape typology of small lakes and the possibilities of their economic use (on the example of the western part of the Vologda Region): Geographical sciences PhD thesis.]. Herzen Leningrad State Pedagogical Institute, Leningrad, 260 pp. [In Russian].

- Vorobyev GA (1977) Landscape types of overgrowing of lakes in the Vologda Land O'Lakes. In: Tolokonnikova TK (Ed.) Natural conditions and resources of the north of the European part of the USSR, II. Vologda State Pedagogical Institute, Vologda, 48-60 pp. [In Russian].
- Vorobyev GA, Korobeynikova LA (1981) Hydrological and hydrochemical characteristics of lakes. In: Lyapkina AA, Shevelev NN (Eds) Lake resources of the Vologda Region. Vologda State Pedagogical Institute, Vologda, 16-26 pp. [In Russian].
- Vorobyev GA (Ed.) (2007) Природа Вологодской области. [Nature of the Vologda Region]. Izdatel'skiy Dom Vologzhanin Publ., Vologda, 434 pp. [In Russian]. [ISBN 978-5-87822-290-7]
- Wieczorek J, Bloom D, Guralnick R, Blum S, Döring M, Giovanni R, Robertson T, Vieglais D (2012) Darwin Core: An Evolving Community-Developed Biodiversity Data Standard. PLOS One 7 (1): e29715. https://doi.org/10.1371/journal.pone.0029715